
LOT C VICTORIA AVE KASLO, BC \$183,000





DETAILS

This is a 1.36-acre vacant plot located within the village limits of Kaslo, BC.

While services are available nearby, they're not yet connected to the property.

It's conveniently close to the school, health center, downtown shops, and cultural attractions.

Kaslo, situated on the shores of Kootenay Lake, offers stunning scenery with snow-capped mountains, pristine creeks, and lakes.

Whether you prefer relaxing or active outdoor pursuits, there's something for everyone, from hiking to boating or swimming in the lake.

Kaslo embodies the laid-back lifestyle of the Kootenays, making it an ideal place to slow down and build your dreams on this blank canvas..

MLS: 2476304 **Size**: 1.36 acres

Services available: municipal water, septic permit required, hydro and internet



TITLE

TITLE SEARCH PRINT 2023-05-31, 08:28:21
File Reference: Requestor: Kul Nijjar

Declared Value \$ 30000

CURRENT INFORMATION ONLY - NO CANCELLED INFORMATION SHOWN

Land Title District NELSON
Land Title Office NELSON

Title Number XK249 From Title Number K13916

Application Received 1996-01-04

Application Entered 1996-01-09

Registered Owner in Fee Simple

Registered Owner/Mailing Address:

Nelson Trail Assessment Area

Kaslo, Village of

Taxation Authority

Description of Land

Parcel Identifier: 013-049-518

Legal Description:

LOT C DISTRICT LOT 208 KOOTENAY DISTRICT PLAN 9965

Legal Notations NONE

Charges, Liens and Interests NONE

Duplicate Indefeasible Title NONE OUTSTANDING

Transfers NONE

Pending Applications NONE

TAX ASSESSMENT



The information in this report is provided for your information and convenience. If the information has been altered for any reason from the format in which it was originally received verification may be required by BC Assessment. In any case of doubt, the official BC Assessment records shall prevail.

KASLO

Area-Jurisdiction-Roll: 21-533-00252.030



Total value	\$187,000
2024 assessment as of July	y 1, 2023
Land	\$187,000
Buildings	\$0
Previous year value	\$183,000
Land	\$183,000
Buildings	\$ 0

Property information				
Year built				
Description	Vacant Residential Less Than 2 Acres			
Bedrooms				
Baths				
Carports				
Garages				
Land size	1.36 Acres			
First floor area				
Second floor area				
Basement finish area				
Strata area				
Building storeys				
Gross leasable area				
Net leasable area				
No.of apartment units				

Legal description and parcel ID

LOT C, PLAN NEP9965, DISTRICT LOT 208, KOOTENAY LAND DISTRICT

PID: 013-049-518

Sales history (last 3 full calendar years)

No sales history for the last 3 full calendar years

Manufactured home

Width

Length

Total area

PROPERTY DISCLOSURE STATEMENT



PROPERTY DISCLOSURE STATEMENT LAND ONLY

PAGE 1 of 3 PAGES

Date of disclosure: April 08 2024



ADDRESS: LOT C VICTORIA AVENUE BC VOG 1M0

(the "Land"

THE SELLER IS RESPONSIBLE for the accuracy of the answers on this Property Disclosure Statement and where uncertain should reply "Do Not	THE SELLER SHOULD INITIAL THE APPROPRIATE REPLIES.			
Know." This Property Disclosure Statement constitutes a representation under any Contract of Purchase and Sale if so agreed, in writing, by the Seller and the Buyer.	YES	NO	DO NOT KNOW	DOES NOT APPLY

1.LAND

A. Are you aware of any encroachments, unregistered easements or unregistered rights-of-way?	964		
B. Are you aware of any existing tenancies, written or oral?	Tak		AVE BY
C. Are you aware of any past or present underground oil storage tank(s) on the Land?	TaH		
D. Is there a survey certificate available?		7014	
E. Are you aware of any current or pending local improvement levies/ charges?	Tau		
F. Have you received any other notice or claim affecting the Land from any person or public body?	TON		
G. Is the Land managed forest lands?	Tak	1- 1	
H. Is the Land in the Agricultural Land Reserve?	Tan		
I. Are you aware of any past or present fuel or chemical storage anywhere on the Land?	Tay		
J. Are you aware of any fill materials anywhere on the Land?	Tay		
K. Are you aware of any waste sites, past or present, excluding manure storage anywhere on the Land?	TEK		
L. Are you aware of any uncapped or unclosed water wells on the Land?	Tan		
M. Are you aware of any water licences affecting the Land?	Tay	- 17	
N. Has the Land been logged in the last five years?	TOU	11	
(i) If yes, was a timber mark/licence in place?			
(ii) If yes, were taxes or fees paid?			
O. Is there a plot plan available showing the location of wells, septic systems, crops etc.?	Tall		

	1		
-	_	 AITLA	

SELLER'S INITIALS

#5 2023, British Columbia Real Estate Association ("BCREA"). All rights reserved. This form was developed by BCREA for the use and reproduction by BC REALTORS* and other parties authorized in writing by BCREA. Any other use or reproduction is prohibited except with prior written consent of ECREA. This form is not to be altered when printing or reproducing the standard pre-set portion. BCREA bears no liability for your use of this form.

PROPERTY DISCLOSURE STATEMENT

ATE OF DISCLOSURE						
DDRESS: LOT C VICTORIA AVENUE Easlo BC						
YES	NO	DO NOT KNOW	APPLY			
			JOBH			
			THE			
			THE			
			79P			
			741			
			7911			
	As-					
	Tay					
	Tal					
	YES		YES NO DO NOT			

0.2023, Brosh Columbia Real Estate Association ("BCREA"). All rights reserved. This form was developed by BCREA for the use and reproduction by BC REALTORS* and other parties authorized in writing by BCREA. Any other use or reproduction is prohibited except with prior written consent of BCREA. This form is not to be altered when printing or reproducing the standard pre-set portion.

BCREA bears no liability for your use of this form.

PROPERTY DISCLOSURE STATEMENT

April 08 2024				PAGE 3 of	3 PAGES
DATE OF DISCLOSURE					
ADDRESS: LOT C VICTORIA AVENUE	Kaslo		BC	V0G 1M0	
4. GENERAL (continued)		YES	NO	DO NOT KNOW	DOES NOT APPLY
C. Are you aware of any existing or proposed heritage r affecting the Land (including the Land being designat "heritage site" or as having "heritage value" under the Conservation Act or municipal legislation)?	ed as a	1	FI		
D. Are you aware of any existing or proposed archaeolo restrictions affecting the Land (including the Land be as an archaeological site or as having archaeological applicable law)?	ing designated		AH		
p		•			

5. ADDITIONAL COMMENTS AND/OR EXPLANATIONS (Use additional pages if necessary)

The Seller states that the information provided is true, based on the Seller's current actual knowledge as of the date on page 1. Any important changes to this information made known to the Seller will be disclosed by the Seller to the Buyer prior to closing. The Seller acknowledges and agrees that a copy of this Property Disclosure Statement may be given to a prospective Buyer.

PLEASE R	EAD THE INFORMATION PAGE BEFORE SIG	NING.
	SELLER(S)	SELLER(S)
	r has received, read and understood a sig brokerage on the day of	
	rty Disclosure Statement as the starting ect the Land and, if desired, to have ce.	
BUYER(S)	BUYER(S)	BUYER(S)

The Seller and the Buyer understand that neither the Listing nor Selling Brokerages or their Managing Brokers, Associate Brokers or Representatives warrant or guarantee the information provided about the Land.

*PREC represents Personal Real Estate Corporation

Trademarks are owned or controlled by The Canadian Real Estate Association (CREA) and identify real estate professionals who are members of CREA (REALTOR®) and/or the quality of services they provide (MLS®).

BC1008 REV. NOV 2023

COPYRIGHT BC REAL ESTATE ASSOCIATION

© 2023, British Columbia Real Estate Association ("BCREA"). All rights reserved. This form was developed by BCREA for the use and reproduction by BC REALTORS® and other parties authorized in writing by BCREA. Any other use or reproduction is prohibited except with prior written consent of BCREA. This form is not to be altered when printing or reproducing the standard pre-set portion. BCREA bears no liability for your use of this form.



EXPENSES

Property Taxes:

2023

\$1,092.09



RDCK MAP

6/6/23, 4:26 AM

SECTIONAL DISTRICT

RDCK Property Report

Area of Interest (AOI) Information

Area: 1.36 acres

Jun 6 2023 4:25:42 Pacific Daylight Time



RDCK MAP

6/6/23, 1:26 AM about:blank

Cadastre - Legal Parcels

#	Folio	PID	Site Address	Actual Use	Plan Number	
1	533.00252.030	013-049-518	,	Vacant Residential Less Than 2 Acres	NEP9965	
#	LTO Number	Lot	Block	District Lot	Land District	
1	XK249	С	-	208	KOOTENAY	

#	Legal Long	Lot Size	Lot Description	Area(acres)
1	LOT C PLAN NEP9965 DISTRICT LOT 208 KOOTENAY LAND DISTRICT	1.36	ACRES	1.36

Electoral Areas

#	Area Name	Director	Area(acres)
1	Kaslo	Suzan Hewat	1.36

Fire Service Areas

#	Bylaw	Department	Area(acres)
1	2300	KASLO	1.36

Water Systems

#	District	Bylaw	Service Type	Area(acres)
1	KASLO	-	MUNICIPAL	1.36

Zoning

#	Zoning Class	Class Description	Area Name	Bylaw Number	Area(acres)
1	R1	Single and Two Family Residential	Village of Kaslo	1130	1.36

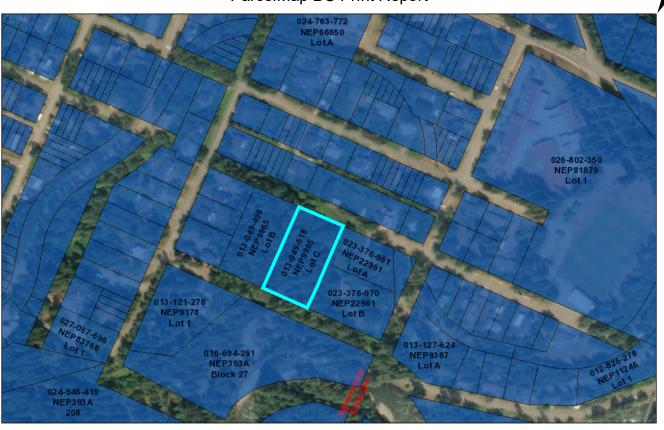
Official Community Plan

#	Bylaw	Class	Class Description	Legend	Area(acres)
1	1280	RN	Neighbourhood Residential	Suburban Residential	1.36

The mapping information shown are approximate representations and should be used for reference purposes only.

LTSA MAP

ParcelMap BC Print Report



June 6, 2023

Interest

WARNING: MAP IS NOT PRINTED TO SCALE

Source: Esri, Maxar, Earthstar Geographics, and the GIS User Community

Cadastral data from ParcelMap BC Copyright 2022 LTSA

ZONING

Land Use

Subject Property Designation Summary

Datasource	Subject Property Designation
Zoning	Code: R1 Description: Single Family and Two Family Residential Zone
Official Community Plan	RN - Neighbourhood Residential
Neighbourhood Community Plan	Not Applicable
Floodplain Data	Status: Not in Floodplain

Zoning

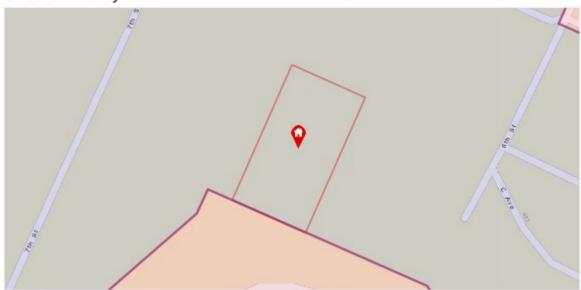


Subject Property Designations:

Code: R1

Description: Single Family and Two Family Residential Zone

Official Community Plan



Subject Property Designations:

RN - Neighbourhood Residential

ZONING

ZONING REGULATIONS R-1 – SINGLE FAMILY AND TWO FAMILY RESIDENTIAL

Permitted Uses

- a. Single Family Dwelling and Two Family Dwelling
- b. School, Church, Hospital, Personal Care Facility and Day Care
- c. Public buildings and uses
- d. Accessory Uses and Buildings
- e. Home occupation
- f. Bed and Breakfast, subject to the regulations in section 2.9.
- g. Carriage House, subject to the requirements of section 2.13.

Site Area and Frontage

- a. Site area (minimum) 765m2
- b. Street Frontage (minimum) 22m or 1/10 of lot perimeter, whichever is greater

<u>Height</u>

a. Building height (maximum) - 10m

Setbacks and Projections

- a. Front Yard setback (minimum) 7.5m
- b. Rear Yard setback (minimum) 4.5m
- c. Side Yard setback (minimum) 1.5m from interior lot line
- d. Side Yard setback (minimum) 4.5m from exterior lot line
- e. Projections (maximum) 0.6m into setback

Site Coverage, Open Site Space and Parking

- a. Site coverage (maximum) 40%
- b. Open site space (minimum) 30% of the area of a lot and 33% of a rear yard
- c. Parking Subject to the regulations in Section 4

COMMUNITY INFORMATION

Туре	Centre	Distance (km)	Driving Time
School	J.V. Humphries, Kaslo	600m	2 min
Shopping	Front Street, Kaslo	1.4	5 min
Airport	West Kootenay Regional Airport, Castlegar	111	1 hr 35 min
Airport	Trail Regional Airport	148	2 hr 4 min
	Nelson, BC	69.9	1 hr 5 min
	Spokane, WA	308	4 hr 11 min
	Kelowna, BC	333	4 hr 45 min
Major Cities	Cranbrook, BC	228	3 hr 38 min
	Calgary, AB	605	7 hr 13 min
	Vancouver, BC	757	8 hr 33 min
	Victorian Community Health Centre, Kaslo	1	5 min
Hospital/	North Kootenay Lake Community Services	1.4	5 min
Medical Centre	Kootenay Boundary Regional Hospital, Trail	140	2 hr
	Kootenay Lake Hospital, Nelson	69.5	1 hr 3 min
	Kootenay Lake Dental Clinic, Nelson	70.1	1 hr 6 min
Dentist	Nelson Ave Dental Clinic, Nelson	67.8	1 hr
	Silverton Dental Clinic, Silverton	51.8	51 min
Postal Services Canada Post, Kaslo		1	4 min
Library	Kaslo and District Public Library	1.3	4 min

Kaslo

Kaslo, with a population of just 1,000 is actually the largest community on the main body of Kootenay Lake. Kaslo is nestled in a valley, surrounded by a lush forest and Kootenay Lake. Downtown is thriving with artisans and artists, and a beautiful park with pristine beaches lines the village. Heritage buildings have been lovingly restored, along with the S.S. Moyie, the world's oldest intact sternwheeler.

The area's waterways and surrounding mountains provide plenty of opportunity for outdoor adventure.

Outdoor Recreation

Explore Kootenay Lake in a powerboat, sailboat, kayak, or canoe. Renting a houseboat from Kaslo's Shipyard's fleet is another option. Go hiking on groomed trails or wilderness terrain in provincial parks. There are no less than five of these (and one rugged conservancy) nearby, including the stunning Kokanee Glacier Provincial Park. Boating, sport fishing, swimming, water-skiing, kayaking, canoeing, scuba diving, hiking, mountain & tour biking, ATV touring, golfing, horseback riding, cross-country skiing, snowmobiling, cat-skiing, heli-skiing, paragliding.

Weather	
Average Yearly Rainfall (mm): 698	Average Yearly Snowfall (cm): 188
Highest Temperature (c): 25	Lowest Temperature (c): -5

COMMUNITY INFORMATION

Recreational Facilities

Facilities in and around Kaslo include a 9 hole golf course, Ice Arena for public skating, hockey and curling, a number of Provincial Parks and campgrounds, a skateboard park, public beaches, tennis courts and riding arena.

Historic and Heritage Sites

Kaslo village itself is home to several important historic and heritage sites including the SS Moyie, the world's oldest intact passenger sternwheeler. Its restoration has been passionately pursued by spirited volunteers for more than half a century. Abroad the SS Moyie enter a world of classic Victorian design and engineering and learn a whole lot about Kootenay Lake history.

Festivals and Events

Give a big round of applause to this tiny community for hosting an exceptionally charming jazz event.

<u>The Kaslo Jazz Festival</u> draws music-lovers from far and wide in August, as people come to see live music from international swing, blues and jazz musicians. The music festival has been staged every August since 1991. Audiences line the beach to enjoy incredible jazz music performed from a floating stage.

<u>The IDidaRide and Run</u> is another popular event for keen runners and mountain bikers, held in August. The event offers five events—three rides and two runs. The 41km is a ride only, while the 20km and 8.5km are ride or run events.

<u>May Days</u> is a century old Kaslo tradition, featuring maypole dancing, loggers' sports, and a parade that offers double the fun by circling the village centre twice.

Geography

The village of Kaslo is the largest community located on the main body of Kootenay Lake. Most of the village of Kaslo sits on the floodplain formed by the outflow of the Kaslo River. The remainder of the village is located on bench land above the downtown core. The village is framed by the Purcell Mountain Range to the east and the Selkirk Mountain Range to the west. Mount Loki (2,779m/9,117ft) rises dramatically across Kootenay Lake and is a popular hike for locals. The Selkirks are home to the Goat Range and Kokanee Glacier Provincial Parks. Both parks offer a full range of four season recreational opportunities.


Economy

Overall, the average employment rate of Kaslo, BC is growing at an average of 0.14% per year over the past 15 years. In the last two census, its employment rate grew by 9 per cent, an average growth rate of 4.57% from 2011 to 2016. A growing employment rate signals that competition between job applicants are intensifying and that finding a job is becoming harder. It can also mean lower tax revenues for governments in the next few years, as people will have lower incomes to be taxed.

Government

The Village of Kaslo is governed by a Mayor and four councillors and is administered by three professional staff.

PICTURES



RESOURCES

Kul Nijjar, Your Kootenay Property Matchmaker: http://kootenaybc.com/

Village of Kaslo: http://www.kaslo.ca/

Chamber of Commerce: http://www.kaslochamber.com/

Kaslo and Area Guide: http://visitkaslo.com/

Regional District of Central Kootenay: http://www.rdck.ca/

For building permits, land use and planning, fire services, parks and recreation etc.

Municipal Garbage Collection: http://www.kaslo.ca/content/municipal-waste-collection

Municipal garbage collection is in on Tuesdays

Bags must have an orange tag sold by either the Village Office or Barren's sports shop. The cost of a tag is the same as the tipping fee for a bag of residential garbage at the RDCK* transfer station.

*There is no minimum number of bags covered by taxes or annual user fees. You must buy tags for all garbage that you put out.

Recycle BC blue bag/ container curbside collection is at no additional fee and is not funded through user fees or property taxation.

Waste Disposal: http://www.rdck.ca/EN/main/services/waste-recycling

Water Analysis: https://kaslo.civicweb.net/filepro/documents/7399
*Open latest Circulation Package for up-to-date water analysis reports

Satellite TV Providers:

Shaw: https://www.shaw.ca

Internet

Kaslo infoNet Society: https://kin.bc.ca/

East Shore Internet Society: http://www.eastshoreinternet.ca/

Columbia Wireless: http://columbiawireless.ca/

Telus: https://www.telus.com

Hospital

Victorian Community Health Centre: https://www.interiorhealth.ca

Post Office

Canada Post: https://www.canadapost.ca