567 LARCH DRIVE, KASLO BC \$699,000





DETAILS

Modern 3-Storey Home with Rooftop Patio in Kaslo, BC

Situated amid the breathtaking landscapes of the Kootenays, this newly constructed 3-storey home on Larch Drive in Kaslo, BC, is a stunning example of modern design harmonizing with natural beauty. Boasting spectacular views of Kaslo Bay and Kootenay Lake, this property features 2 bedrooms, 2 bathrooms, and an expansive rooftop patio complete with a built-in fireplace—perfect for relaxing or entertaining while soaking in the surrounding scenery.

Designed with efficiency and convenience in mind, this home is built using low-maintenance materials, ensuring you can spend less time on upkeep and more time enjoying the tranquil lifestyle Kaslo offers. Whether you're seeking a full-time residence, a seasonal getaway, or a savvy investment, this versatile home is ready to meet your needs.

Set within the community of Kaslo BC, this property offers unparalleled access to outdoor adventures, from scenic hiking trails to the pristine waters of Kootenay Lake. Life here is about embracing simplicity and serenity, with mornings spent exploring nature and evenings unwinding under a canopy of stars.

Don't miss this opportunity to make this exceptional property your own and experience the unmatched beauty and lifestyle of the Kootenays. Contact your REALTOR® today for more information or to schedule a viewing.

Size: 0.284 acres Services: municipal water, sewer, and hydro available



TAX ASSESSMENT



The information in this report is provided for your information and convenience. If the information has been altered for any reason from the format in which it was originally received verification may be required by BC Assessment. In any case of doubt, the official BC Assessment records shall prevail.

567 LARCH DR KASLO

Area-Jurisdiction-Roll: 21-533-00460.308



Total value \$80	7,000
------------------	-------

2025 assessment as of July 1, 2024

Land \$192,000 Buildings \$615,000 Previous year value \$750,000 Land \$225,000 Buildings \$525,000		
Previous year value \$750,000 Land \$225,000	Land	\$192,000
Land \$225,000	Buildings	\$615,000
7	Previous year value	\$750,000
Buildings \$525,000	Land	\$225,000
	Buildings	\$525,000

Property information

Year built	2015		
Description	3 STY house - Semi-Custom		
Bedrooms	2		
Baths	2		
Carports			
Garages			
Land size	12371 Sq Ft		
First floor area	576		
Second floor area	666		
Basement finish area			
Strata area			
Building storeys	3		
Gross leasable area			
Net leasable area			
No.of apartment units			

Legal description and parcel ID

LOT 8, PLAN NEP89112, DISTRICT LOT 208, KOOTENAY LAND DISTRICT

PID: 027-981-746

Sales history (last 3 full calendar years)

No sales history for the last 3 full calendar years

Manufactured home

Width

Length

Total area

Register with BC Assessment



Search properties on a map



Compare property information and assessment values



Store and access favourite properties across devices



View recently viewed properties

TITLE

TITLE SEARCH PRINT 2023-09-12, 08:37:20

File Reference: Requestor: Kul Nijjar

Declared Value \$137500

CURRENT INFORMATION ONLY - NO CANCELLED INFORMATION SHOWN

Land Title District NELSON
Land Title Office NELSON

Title Number CA4460016 From Title Number CA2922298

Application Received 2015-06-12

Application Entered 2015-06-16

Registered Owner in Fee Simple

Registered Owner/Mailing Address:

AS JOINT TENANTS

Taxation Authority Nelson Trail Assessment Area

Kaslo, Village of

Description of Land

Parcel Identifier: 027-981-746

Legal Description:

LOT 8 DISTRICT LOT 208 KOOTENAY DISTRICT PLAN NEP89112

Legal Notations NONE

Charges, Liens and Interests

Nature: STATUTORY RIGHT OF WAY

Registration Number: V14579

Registration Date and Time: 1986-06-19 10:26

Registered Owner: WEST KOOTENAY POWER AND LIGHT COMPANY, LIMITED

Remarks: INTER ALIA

Nature: STATUTORY RIGHT OF WAY

Registration Number: KM163970
Registration Date and Time: 1998-07-09 11:05

Registered Owner: THE CORPORATION OF THE VILLAGE OF KASLO

Remarks: INTER ALIA



PROPERTY DISCLOSURE STATEMENT RESIDENTIAL

PAGE 1 of 4 PAGES

Date of disclosure: January 1133/25



The following is a statement made by the Seller concerning the premises located at:

ADDRESS: 567 LARCH Drive Kaslo VOG 1HO (the "Premises") THE SELLER IS RESPONSIBLE for the accuracy of the answers on this THE SELLER SHOULD INITIAL Property Disclosure Statement and where uncertain should reply "Do Not THE APPROPRIATE REPLIES. Know." This Property Disclosure Statement constitutes a representation DOES NOT DO NOT under any Contract of Purchase and Sale if so agreed, in writing, by the YES NO. KNOW APPLY Seller and the Buyer. 1. LAND A. Are you aware of any encroachments, unregistered easements or PH unregistered rights-of-way? B. Are you aware of any existing tenancies, written or oral? 38 C. Are you aware of any past or present underground oil storage tank(s) PHH on the Premises? D. Is there a survey certificate available? 强 E. Are you aware of any current or pending local improvement levies/ 耀 F. Have you received any other notice or claim affecting the Premises $M_{\rm c}^{\rm p}$ from any person or public body? 2 SERVICES A. Please indicate the water system(s) the Premises use: A water provider supplies my water (e.g., local government, private utility □ I have a private groundwater system (e.g., well) ■ Water is diverted from a surface water source (e.g., creek or lake) ■ Not connected Other_ B. If you indicated in 2.A. that the Premises have a private groundwater or private surface water system, you may require a water licence issued by the provincial government. 船 (i) Do you have a water licence for the Premises already? (ii) Have you applied for a water licence and are awaiting response? 船 C. Are you aware of any problems with the water system? μĻ'n D. Are records available regarding the quality of the water available (such as geochemistry and bacteriological quality, water treatment 249 installation/maintenance records)?

BUYER'S INITIALS

BC1002 REV. NOV 2023

SELLER'S INITIALS

COPYRIGHT BC REAL ESTATE ASSOCIATION

© 2023, British Columbia Real Estate Association ("BCREA"). All rights reserved. This form was developed by BCREA for the use and reproduction by BC REALTORS" and other parties authorized in writing by BCREA, Any other use or reproduction is prohibited except with prior written consent of BCREA. This form is not to be altered when printing or reproducting the standard pre-set portion BCREA bears no liability for your use of this form



Authentisign ID: 0D2DB773-B9D1-EF11-88CF-002248299067 January 13 2025 PAGE 2 of 4 PAGES DATE OF DISCLOSURE LARCH Drive ADDRESS: VOG 1110 Kaslo BC DO NOT DOES NOT NO 2 SERVICES (coronwer) YES-KNOW APPLY E. Are records available regarding the quantity of the water available 249 (such as pumping test or flow tests)? F.- Indicate the sanitary sewer system the Premises are connected to: ☐ Community | 他Municipal Septic Lagoon ☐ Not Connected Other G. Are you aware of any problems with the sanitary sewer system? H. Are there any current service contracts; (i.e., septic removal or | jigg | maintenance)? 1. If the system is septic or lagoon and installed after May 31, 2005, $M_0^{\rm H}$ are maintenance records available? # BUILDING A. To the best of your knowledge, are the exterior walls insulated? PSH. B. To the best of your knowledge, is the ceiling insulated? 1884 C. To the best of your knowledge, have the Premises ever contained $N_{\rm H}$ any asbestos products? D. Has a final building inspection been approved or a final occupancy 246 permit been obtained? E. Has the fireplace, fireplace insert, or wood stove installation been approved: 辯 (i) Dy local authorities? (ii) by a WETT certified inspector? F. Are you aware of any infestation or unrepaired damage by insects, 244 rodents or bats? G. Are you aware of any structural problems with any of the buildings? 25%H. Are you aware of any additions or alterations made in the last 25 60 days? I. Are you aware of any additions or alterations made without a required permit and final inspection; e.g., building, electrical, *}}}}:* J. Are you aware of any problems with the heating and/or central air 244 conditioning system? K. Are you aware of any moisture and/or water problems in the walls, 髓 basement or crawl space? L. Are you aware of any damage due to wind, fire or water? $\lambda_{\rm H}^{\rm eff}$ 淵

BUYER'S INITIALS

SELLER'S INITIALS

COPYRIGHT BC REAL ESTATE ASSOCIATION

© 2023, British Columbia Real Estate Association ("BOREA"). All rights reserved. This form was developed by BCREA for the use and reproduction by BC REALTORS" and other parties authorized in writing by BCREA. Any other use or reproduction is prohibited except with prior written consent of BCREA. This form is not to be altered when printing or reproducing the standard pre-set portion. BCREA bears no liability for your use of this form.

Authentisign (D: 0D2DB773-B9D1-EF11-69CF-002248299067

January 13 2025			PAGE 3 of	4 PAGES
DATE OF DISCLOSURE ADDRESS: 567 LARCH Drive Kaslo		вс	VOG 1HD	
3 BUILDING (cor-must)	YES.		KNOW TO NOT	ODES NOT
M. Are you aware of any roof leakage or unrepaired roof damage? (Age of roof if known:				
N. Are you aware of any problems with the electrical or gas system?		[394]		
O. Are you aware of any problems with the plumbing system?		240		1.
P. Are you aware of any problems with the swimming pool and/or hot tub?		(200) (200)		
Q. Do the Premises contain unauthorized accommodation?		7-4-7-5		
R. Are there any equipment leases or service contracts; e.g., security systems, water purification, etc?				
 Were these Premises constructed by an "owner builder," as defined in the Homeowner Protection Act, within the last 10 years? (If so, attach required Owner Builder Disclosure Notice.) 	(<u>%</u>)	\ <u>ur.</u> '		
T. Are these Premises covered by home warranty insurance under the Homeowner Protection Act?		Ng)		
U. Is there a current "EnerGuide for Houses" rating number available for these premises? (i) If yes, what is the rating number? (ii) When was the energy assessment report prepared? (DD/MM/YYYY)				
V. To the best of your knowledge, has the premises been tested for radon? (i) If yes, was the most recent test: short term or slong term (more than 90 days) Level: on date of test (DD/MM/YYY)				
W. Is there a radon mitigation system on the Premises?	2.1 MATE.			
(i) If yes, are you aware of any problems or deficiencies with the radon mitigation system?	[<u>245</u>]	(n'x)		
4. GENERAL.		(0.11)		
A. Are you aware if the Premises have been used to grow cannabis (other than as permitted by law) or to manufacture illegal substances?		(<u>%</u> H)		
B. Are you aware of any latent defect in respect of the Premises? For the purposes of this question, "latent defect" means a defect that cannot be discerned through a reasonable inspection of the Premises that renders the Premises: (a) dangerous or potentially dangerous to occupants; or (b) unfit for habitation.				
BUYER'S INITIALS			V	S INITIALS

BC1002 REV. NOV 2023

COPYRIGHT BC REAL ESTATE ASSOCIATION

© 2023, Biritish Columbia Real Estate Association ("BCREA"). All rights reserved. This form was developed by BCREA for the use and reproduction by BC REALTORS" and other parties authorized in writing by BCREA. Any other use or reproduction is prohibited except with prior written consent of BCREA. This form is not to be altered when printing or reproducing the standard pre-set portion. BCREA bears no liability for your use of this form.



Authentisign ID: 0D2D8773-89D1-EF11-89CF-002248299057

January 13 2025	PAGE 4 of 4 PAGES
DATE OF DISCLOSURE	

ADDRESS: 567 LARCH Drive Kaslo BC V00 1M0

4 GENERAL (communical)	YES.	NO	KNOW	ODES NOT
C. Are you aware of any existing or proposed heritage restrictions affecting the Premises (including the Premises being designated as a "heritage site" or as having "heritage value" under the Heritage Conservation Act or municipal legislation)?		(<u>%</u>)		
D. Are you aware of any existing or proposed archaeological restrictions affecting the Premises (including the Premises being designated as an archaeological site or as having archaeological value under applicable law)?		(<u>240</u>)		

5. ADDITIONAL COMMENTS AND/OR EXPLANATIONS (Use additional pages if necessary)

The Seller states that the information provided is true, based on the Seller's current actual knowledge as of the date on page 1. Any important changes to this information made known to the Seller will be disclosed by the Seller to the Buyer prior to closing. The Seller acknowledges and agrees that a copy of this Property Disclosure Statement may be given to a prospective Buyer.

- Authorisson PLE	ASE READ THE INFORMATION PAGE BEF	ORE SIGNING.
Paul Hugh Hoefer	V 404	
SELLER(S) Paul Hugh Hoefer	SELLER(S) Kari Ann Koshiol	SELLER(S)
,	Buyer has received, read and understo eller's brokerage on the day	od a signed copy of this Property Disclosure of yr
The prudent Buyer will use this Pro	perty Disclosure Statement as the start	ting point for the Buyer's own inquiries.
The Buyer is urged to carefully in inspection service of the Buyer's		have the Premises inspected by a licensed
The Buyer acknowledges that al	l measurements are approximate.	
BUYER(S)	BUYER(S)	BUYER(S)
The Seller and the Buver understan	d that neither the Listing nor Selling Bro	kerages or their Managing Brokers, Associate

The Seller and the Buyer understand that neither the Listing nor Selling Brokerages or their Managing Brokers, Associate Brokers or Representatives warrant or guarantee the information provided about the Premises.

*PREC represents Personal Real Estate Corporation

Trademarks are owned or controlled by The Canadian Real Estate Association (CREA) and identify real estate professionals who are members of CREA (REALTOR*) and/or the quality of services they provide (MLS*).

SC1002 REV. NOV 2023 COPYRIGHT BC REAL ESTATE ASSOCIATIO

© 2023, British Columbia Real Estate Association ("BCREA"). All rights reserved. This form was developed by BCREA for the use and reproduction by BC REALTORS® and other parties authorized in writing by BCREA. Any other use or reproduction is prohibited except with prior written consent of BCREA. This form is not to be altered when printing or reproducing the standard pre-set portion. BCREA bears no liability for your use of this form.



EXPENSES

Property Taxes:

2024 \$4696



Sewer & Water:

2024 \$774 / year



Insurance (Western Financial Group):

2023 \$1955 / year



^{*}Buyers must do their own due diligence of services/utilities availability and the connection/installation costs involved.

LOWER FLOORPLAN



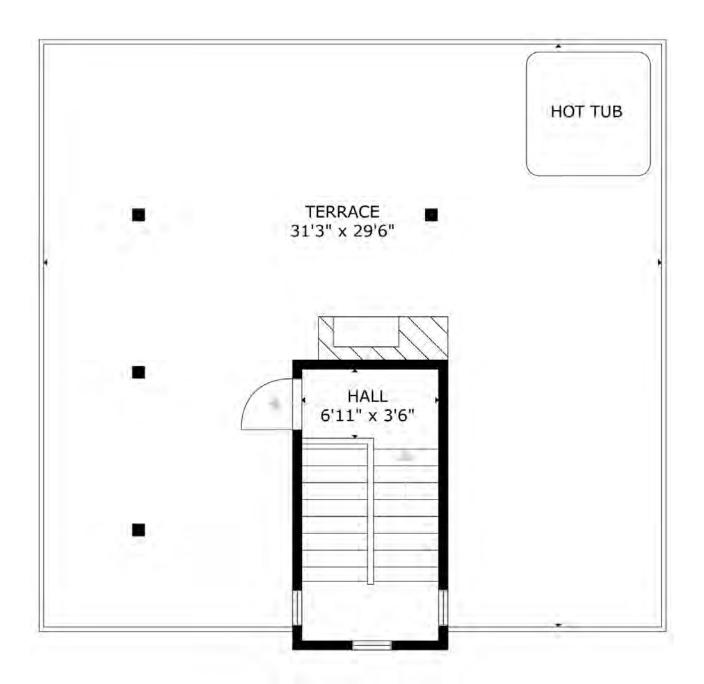
GROSS INTERNAL AREA
FLOOR 1: 517 sq.ft, FLOOR 2: 517 sq.ft, FLOOR 3: 97 sq.ft
EXCLUDED AREAS: TERRACE: 818 sq.ft
TOTAL: 1131 sq.ft

MAIN FLOORPLAN



GROSS INTERNAL AREA
FLOOR 1: 517 sq.ft, FLOOR 2: 517 sq.ft, FLOOR 3: 97 sq.ft
EXCLUDED AREAS: TERRACE: 818 sq.ft
TOTAL: 1131 sq.ft

UPPER FLOORPLAN



GROSS INTERNAL AREA
FLOOR 1: 517 sq.ft, FLOOR 2: 517 sq.ft, FLOOR 3: 97 sq.ft
EXCLUDED AREAS: TERRACE: 818 sq.ft
TOTAL: 1131 sq.ft

OCCUPANCY PERMIT



OCCUPANCY PERMIT

This certifies that the building constructed under permit number 7/2015 at the following address: 567 Larch Drive Kaslo may now be occupied.

OWNER:

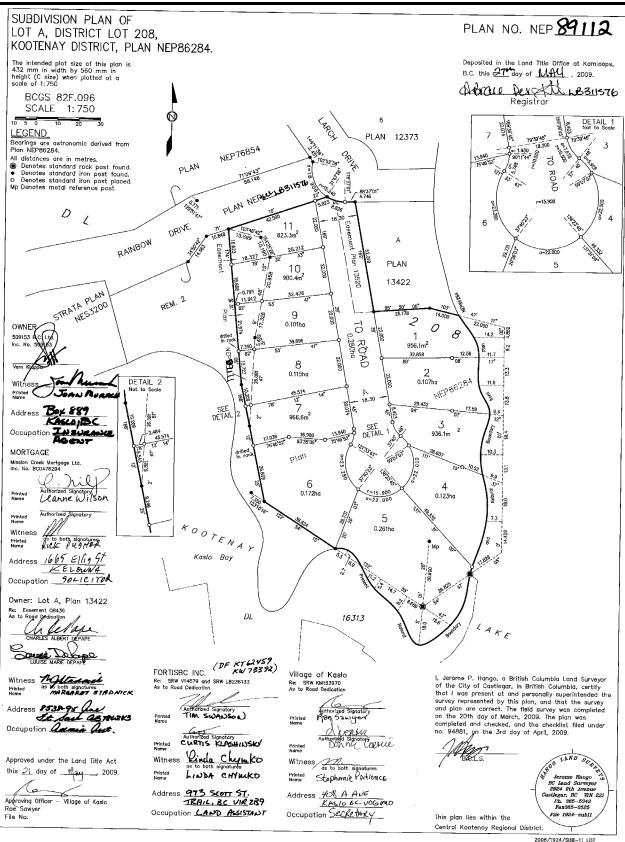
LEGAL DESCRIPTION: Lot 8 District Lot 208 Kootenay District Plan NEP89112

APPROVED OCCUPANCY: Single Family Dwelling

DATE: Dec 7, 2016

SIGNATURE OF BUILDING OFFICIAL

SUBDIVISION PLAN



RDCK MAP



RDCK Property Report

Area of Interest (AOI) Information

Area: 0.28 acres


Sep 13 2023 13:23:11 Eastern Daylight Time





Cadastre - Legal Parcels

Address Points



Esil Community Maps Contributors, Esil Canada, Esil, HERE, Gamiin, SafeGraph, GeoTechnologies, Inc. METI/NASA, USGS, EPA, US Census Bureau, USDA, NRCan, Parks Canada, Maxar

RDCK REPORT

Cadastre - Legal Parcels

#	Folio	PID	Site Address	Actual Use	Plan Number
1	533.00460.308	027-981-746	567 LARCH DR, KASLO	Single Family Dwelling	NEP89112
#	LTO Number	Lot	Block	District Lot	Land District
1	CA4460016	8	1.0	208	KOOTENAY

#	Legal Long	Lot Size	Lot Description	Area(acres)
1	LOT 8 PLAN NEP89112 DISTRICT LOT 208 KOOTENAY LAND DISTRICT	12371	SQUARE FEET	0.28

Addressing

#	Full Address	Unit	Number	Street Name	Street Type	Community	Count
1	567 LARCH DR	-	567	LARCH	DR	Kaslo	1

Electoral Areas

# Area Name		Director	Area(acres)	
1	Kaslo	Suzan Hewat	0.28	

Fire Service Areas

#	Bylaw	Department	Area(acres)
1	2300	KASLO	0.28

Water Systems

#	District	Bylaw	Service Type	Area(acres)
1	KASLO		MUNICIPAL	0.28

Zoning

#	Zoning Class	Class Description	Area Name	Bylaw Number	Area(acres)
1	R1	Single and Two Family Residential	Village of Kaslo	1130	0.28

Official Community Plan

#	Bylaw	Class	Class Description	Legend	Area(acres)
1	1280	RN	Neighbourhood Residential	Suburban Residential	0.28
2	1280	WDA	Waterfront Development Area	Comprehensive Development	< 0.01

The mapping information shown are approximate representations and should be used for reference purposes only.

LTSA MAP





SUMMARY

Summary Sheet

567 LARCH DR Kaslo BC

PID	027-981-746
Registered Owner	HO*, P*
Legal Description	LOT 8 DISTRICT LOT 208 KOOTENAY DISTRICT PLAN NEP89112
Plan	NEP89112
Zoning	R1 - Single Family and Two Family Residential Zone
Community Plan(s)	OCP: RN - Neighbourhood Residential, not in ALR



Year Built	2015	
Lot Size	12338.41 ft²	
Bathrooms	. 2	
Max Elev.	560.59 m	
Floor Area	1242 Ft ²	
Transit Score	-	

Structure	SINGLE FAMILY DWELLING
Bedrooms	2
Dimensions	2
Min Elev.	538.98 m
Walk Score	12 / Car-Dependent
Annual Taxes	2

ASSESSMENT

	2022	96	2023
Building	\$435,000	↑ 17.93	\$513,000
Land	\$189,000	↑ 16.93	\$221,000
Total	\$624,000	↑ 17.63	\$734,000

APPRECIATION

	Date	(\$)	% Growth
Assessment	2023	\$734,000	1 433.82
Sales History	12/06/2015	\$137,500	◆ -18.15
	10/07/2012	\$168.000	-

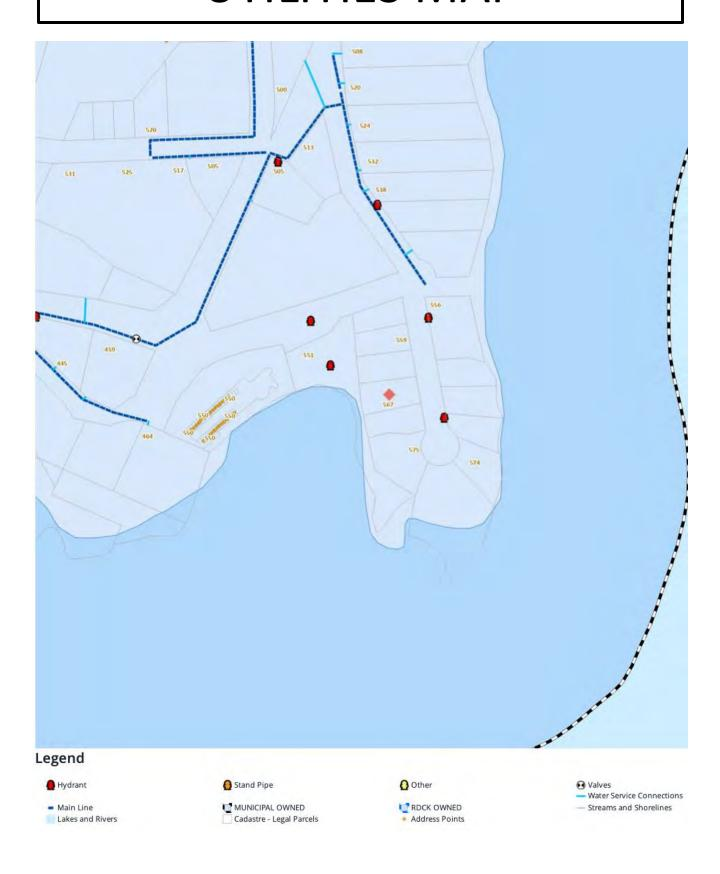
DEVELOPMENT APPLICATIONS

SCHOOL CATCHMENT

	Elementary	Nearest Middle	Secondary
Catchment	J V Humphries	Trafalgar	J V Humphries
School District	SD 8	SD 8	SD 8
Grades	K - 12	6 - 8	K - 12

The enclosed information, while deemed to be correct, is not guaranteed.

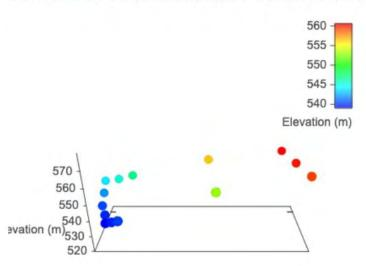
UTILITIES MAP



ELEVATION



The lot dimensions shown are estimated and should be verified by survey plan.



Max Elevation: 560.59 m | Min Elevation: 538.98 m | Difference: 21.60 m

FLOOD MAP



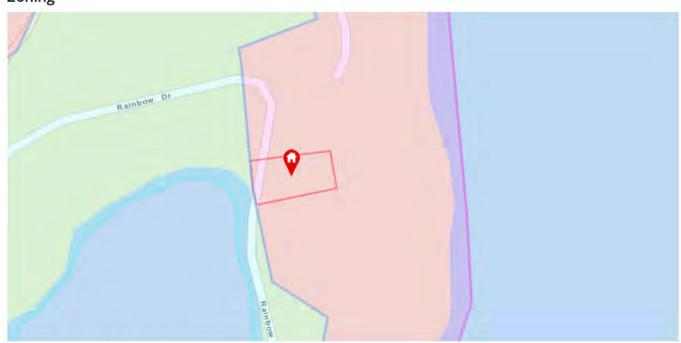
ZONING

Land Use

Subject Property Designation Summary

Datasource	Subject Property Designation	
Zoning	Code: R1 Description: Single Family and Two Family Residential Zone	
Official Community Plan	RN - Neighbourhood Residential	

Zoning



Subject Property Designations:

Code: R1

Description: Single Family and Two Family Residential Zone

Layer Legend:

Code	Description
R1	Single Family and Two Family Residential Zone
C1	Waterfront Commercial Zone

COMMUNITY INFORMATION

Туре	Centre	Distance (km)	Driving Time
School	J.V. Humphries, Kaslo	230m	1 min
Shopping	Front Street, Kaslo	1	4 min
Airport	West Kootenay Regional Airport, Castlegar	110	1 hr 34 min
Airport	Trail Regional Airport	147	1 hr 59 min
	Kelowna, BC	335	4 hr 37 min
	Nelson, BC	69.5	1 hr 4 min
Major Cities	Spokane, WA	307	4 hr 2 min
wajor cities	Cranbrook, BC	227	3 hr 30 min
	Calgary, AB	604	7 hr 12 min
	Vancouver, BC	727	8 hr 26 min
	Victorian Community Health Centre, Kaslo	600m	4 min
Hospital/	North Kootenay Lake Community Services	1	3 min
Medical Centre	Kootenay Boundary Regional Hospital, Trail	140	1 hr 58 min
	Kootenay Lake Hospital, Nelson	69.1	1 hr 3min
	Kootenay Lake Dental Clinic, Nelson	68.8	1 hr 2 min
Dentist	Nelson Ave Dental Clinic, Nelson	67.4	59 min
	Silverton Dental Clinic, Silverton	51.4	48 min
Postal Services	Canada Post, Kaslo	650m	2 min
Library	Kaslo Library	950m	3 min

Kaslo

Kaslo, with a population of just 1,000 is the largest community on the main body of Kootenay Lake. Kaslo is nestled in a valley, surrounded by a lush forest and Kootenay Lake. Downtown is thriving with artisans and artists, and a beautiful park with pristine beaches lines the village. Heritage buildings have been lovingly restored, along with the S.S. Moyie, the world's oldest intact sternwheeler.

The area's waterways and surrounding mountains provide plenty of opportunity for outdoor adventure.

Outdoor Recreation

Explore Kootenay Lake in a powerboat, sailboat, kayak, or canoe. Renting a houseboat from Kaslo's Shipyard's fleet is another option. Go hiking on groomed trails or wilderness terrain in provincial parks. There are no less than five of these (and one rugged conservancy) nearby, including the stunning Kokanee Glacier Provincial Park. Boating, sport fishing, swimming, waterskiing, kayaking, canoeing, scuba diving, hiking, mountain & tour biking, ATV touring, golfing, horseback riding, cross-country skiing, snowmobiling, cat-skiing, heli-skiing, paragliding.

Weather	
Average Yearly Rainfall (mm): 698	Average Yearly Snowfall (cm): 188
Average Highest Temperature (c): 25	Average Lowest Temperature (c): -5

COMMUNITY INFORMATION

Recreational Facilities

Facilities in and around Kaslo include a 9-hole golf course, Ice Arena for public skating, hockey and curling, a number of Provincial Parks and campgrounds, a skateboard park, public beaches, tennis courts and riding arena.

Historic and Heritage Sites

Kaslo village itself is home to several important historic and heritage sites including the SS Moyie, the world's oldest intact passenger sternwheeler. Its restoration has been passionately pursued by spirited volunteers for more than half a century. Abroad the SS Moyie enter a world of classic Victorian design and engineering and learn a whole lot about Kootenay Lake history.

Festivals and Events

Give a big round of applause to this tiny community for hosting an exceptionally charming jazz event.

<u>The Kaslo Jazz Festival</u> draws music-lovers from far and wide in August, as people come to see live music from international swing, blues and jazz musicians. The music festival has been staged every August since 1991. Audiences line the beach to enjoy incredible jazz music performed from a floating stage.

<u>The IDidaRide and Run</u> is another popular event for keen runners and mountain bikers, held in August. The event offers five events-three rides and two runs. The 41km is a ride only, while the 20km and 8.5km are ride or run events.

<u>May Days</u> is a century old Kaslo tradition, featuring maypole dancing, loggers' sports, and a parade that offers double the fun by circling the village centre twice.

Geography

The village of Kaslo is the largest community located on the main body of Kootenay Lake. Most of the village of Kaslo sits on the floodplain formed by the outflow of the Kaslo River. The remainder of the village is located on bench land above the downtown core. The village is framed by the Purcell Mountain Range to the east and the Selkirk Mountain Range to the west. Mount Loki (2,779m/9,117ft) rises dramatically across Kootenay Lake and is a popular hike for locals. The Selkirks are home to the Goat Range and Kokanee Glacier Provincial Parks. Both parks offer a full range of four-season recreational opportunities.

Economy

Overall, the average employment rate of Kaslo, BC is growing at an average of 0.14% per year over the past 15 years. In the last two census, its employment rate grew by 9 per cent, an average growth rate of 4.57% from 2011 to 2016. A growing employment rate signals that competition between job applicants are intensifying and that finding a job is becoming harder. It can also mean lower tax revenues for governments in the next few years, as people will have lower incomes to be taxed.

Government

The Village of Kaslo is governed by a Mayor and four councillors and is administered by three professional staff.

PICTURES













RESOURCES

Kul Nijjar, Your Kootenay Property Matchmaker: http://kootenaybc.com

Village of Kaslo: http://www.kaslo.ca/

For land use and planning, business licensing, taxes, permits inside of the Village of Kaslo limits.

Regional District of Central Kootenay: http://www.rdck.ca/

For building permits, land use and planning, fire services, parks and recreation etc. inside Areas A.K.

Chamber of Commerce: http://www.kaslochamber.com/

Kaslo and Area Guide: http://visitkaslo.com/

Municipal Garbage Collection: http://www.kaslo.ca/content/municipal-waste-collection

Municipal garbage collection is in on Tuesdays. Your garbage must be out by 8:00am to guarantee collection. Bags must have an orange tag sold by either the Village Office or Kaslo Husky (Mohawk). The cost of a tag is the same as the tipping fee for a bag of residential garbage at the RDCK* transfer station.

*There is no minimum number of bags covered by taxes or annual user fees. You must buy tags for all garbage that you put out.

Recycle BC blue container curbside collection is at no additional fee and is not funded through user fees or property taxation.

Waste Disposal: http://www.rdck.ca/EN/main/services/waste-recycling

Water Analysis: https://kaslo.civicweb.net/filepro/documents/7399
*Open latest Circulation Package for up-to-date water analysis reports

Health Care:

Victorian Community Health Centre: 250-353-2291 ext.5

Satellite TV Providers:

Shaw: https://www.shaw.ca/tv/satellite-tv

Internet

Kaslo infoNet Society: https://kin.bc.ca/

East Shore Internet Society: http://www.eastshoreinternet.ca/

Columbia Wireless: http://columbiawireless.ca/

Telus: https://www.telus.com

Hospital

Victorian Community Health Centre: https://www.interiorhealth.ca

Post Office

Canada Post: https://www.canadapost.ca