
185 LAKEVIEW DR, BALFOUR, BC \$155,000





DETAILS

Looking to build your dream home? Then look no further, 185 Lakeview Drive is located in the newly built Grandview heights development, ideally located 20 minutes or so drive from the charming mountain town of Nelson BC, and only a few minutes from the local Balfour store and restaurant. This build site is located at the end of a quiet cul-de-sac, and backs on to crown land, so you will always have a line of trees granting you privacy in the back. From the lot you will have beautiful mountain and lake views, and nearby there is easy access to all the outdoor living the Kootenays provide. You will enjoy fishing, hiking, camping, mountain biking, paddle boarding, skiing, hot springs, and more all right outside your backyard. The lot is just under an acre in size and has power and water located at the lot line. Contact your agent for a viewing!

Size: 0.94 acres

Services: Water, Hydro available. Septic

permit required.



TAX ASSESSMENT



The information in this report is provided for your information and convenience. If the information has been altered for any reason from the format in which it was originally received verification may be required by BC Assessment. In any case of doubt, the official BC Assessment records ahali prevail.

185 LAKEVIEW DR LONGBEACH

Area-Jurisdiction-Roll: 21-707-08265.902



Total value \$141,6	000
---------------------	-----

2025 assessment as of July 1, 2024

Land \$141,000

Buildings \$0

Previous year value \$132,000

Land \$132,000

Buildings \$0

Year built	
Description	Vacant Residential Less Than 2 Acres
Bedrooms	
Baths	
Carports	
Garages	
Land size	.94 Acres
First floor area	
Second floor area	
Basement finish area	
Strata area	
Building storeys	
Gross leasable area	
Net leasable area	
No.of apartment units	

Legal description and parcel ID

STRATA LOT 9, PLAN NESSISI, DISTRICT LOT 6498, KOOTENAY LAND DISTRICT, TOGETHER WITH AN INTEREST IN THE COMMON PROPERTY IN PROPORTION TO THE UNIT ENTITLEMENT OF THE STRATA LOT AS SHOWN ON FORM V

PID: 027-554-856

Sales history (last 3 full calendar years)

May 8, 2022 \$145,000

Manufactured home

Width

Length

Total area

Register with BC Assessment



Search properties on a map



Compare property information and assessment



Store and access favourite properties across devices



View recently viewed properties

EXPENSES

Property Taxes:

2024

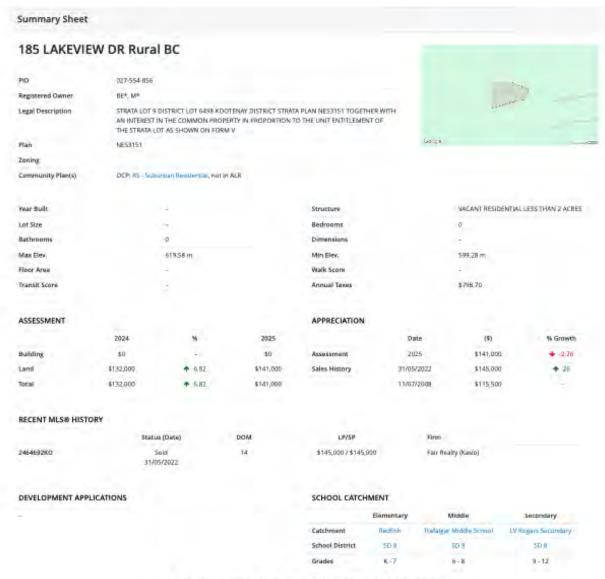
\$798



STRATA FEE

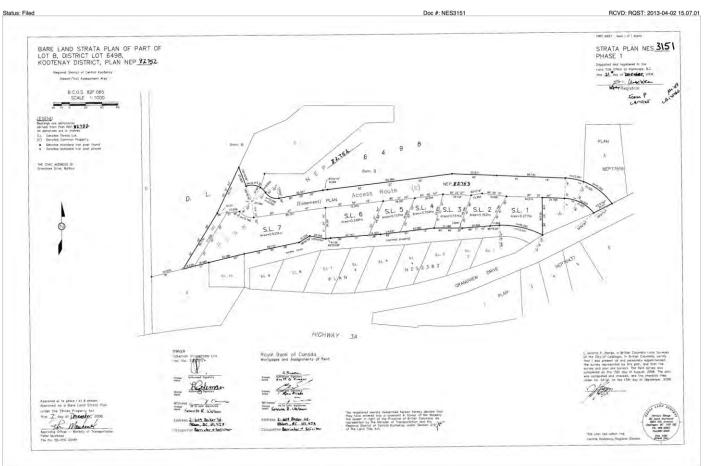
\$393.50/YR

SUMMARY




The enclosed information, while deemed to be correct, is not guaranteed.

SUBDIVISION PLAN



RDCK MAP



Area of Interest (AOI) Information

Area: 0.94 acres

Mar 8 2025 8:42:22 Pacific Standard Time







Starte Sin, Miller Central decylophos, and the SS stern community. Earl Community State Centric Ste. Sen Central, Cent. Serios, Gentral, AACC and Constitutions, No. 547 (1994) 1977, Pts. 187 (2014)

RDCK REPORT



LTSA MAP

ParcelMap BC Print Report



March 8, 2025

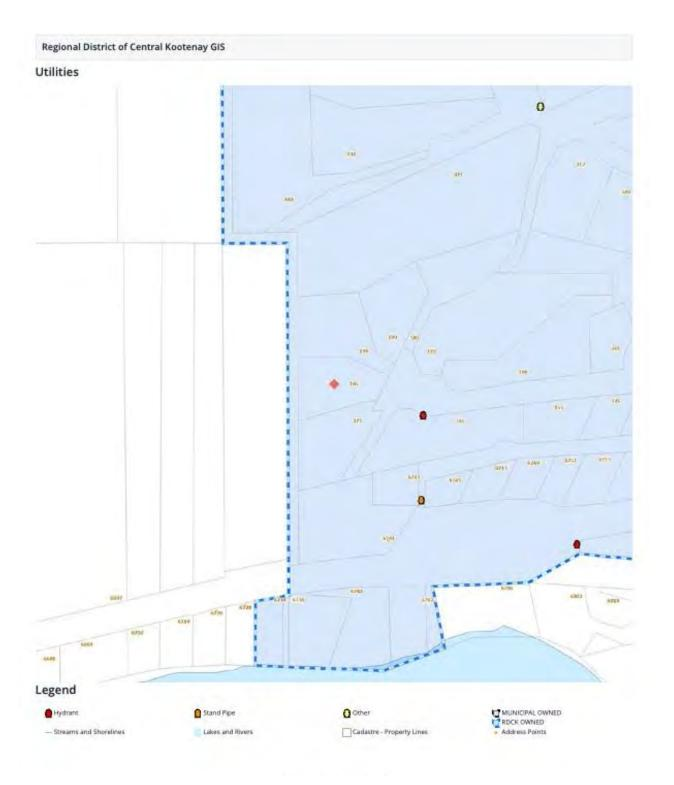
Interest

WARNING: MAP IS NOT PRINTED TO SCALE

Source: Esti, Maxar, Earthstar Geographics, and the GIS User Community

Cedestral data from PercelMap BC Copyright 2022 LTSA

UTILITIES MAP

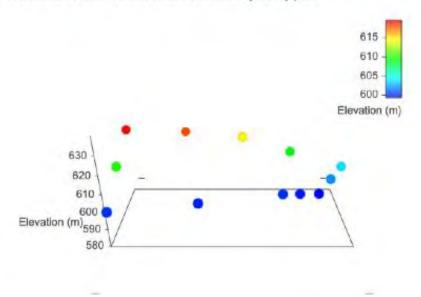


ELEVATION

Estimated Lot Dimensions and Topography

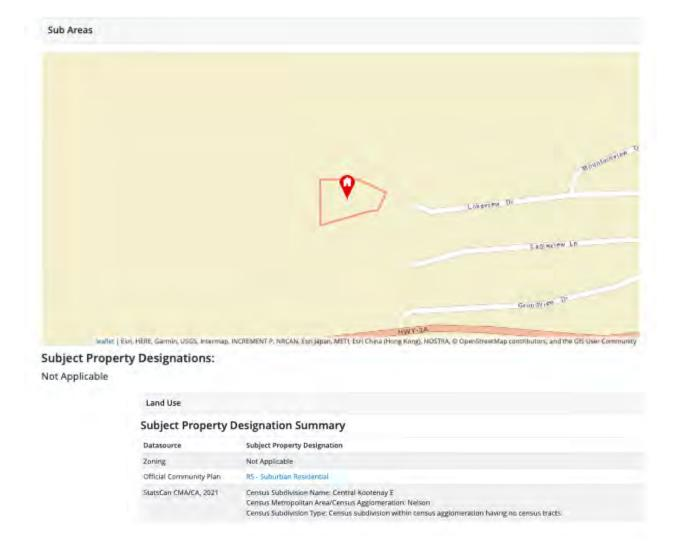


The lot dimensions shown are estimated and should be verified by survey plan.



Max Elevation: 619.58 m | Min Elevation: 599.28 m | Difference: 20.30 m

ZONING



COMMUNITY INFORMATION

Туре	Centre	Distance (km)	Driving Time
School	Redfish Elementary School	12.1	12 min
	Trafalgar Middle School	39.7	39 min
	L.V. Rogers High School	37.3	34 min
Shopping	Nelson BC	38.7	37 min
	Front Street, Kaslo BC	31.7	30 min
Airport	West Kootenay Regional Airport, Castlegar	79.3	1 hr 7 min
	Trail Regional Airport	117	1 hr 35 min
Major Cities	Balfour, BC	5.6	7 min
	Nelson, BC	38.7	37 min
	Spokane, WA	278	3 hr 39 min
	Kelowna, BC	384	4 hr 42 min
	Cranbrook, BC	197	3 hr 12 min
	Calgary, AB	589	7 hr 20 min
	Vancouver, BC	698	8 hr 9 min
Hospital/ Medical Centre	Victorian Community Health Centre, Kaslo	32.3	31 min
	North Kootenay Lake Community Services	31.5	29 min
	Kootenay Boundary Regional Hospital, Trail	109	1 hr 29 min
	Kootenay Lake Hospital, Nelson	38.3	35 min
Dentist	Kootenay Lake Dental Clinic, Nelson	38.9	37 min
	Nelson Ave Dental Clinic, Nelson	36.6	32 min
	Silverton Dental Clinic, Silverton	83.2	1 hr 21 min

Balfour BC

Balfour is a small but vibrant community, offering multitudes of opportunities for the avid hiker, biker, golfer boater and fisherman. Fine dining, great pub food and delicious baked goods will satisfy any craving. Test your skills and play a round or two at our golf courses; the stunning views of the mountains and lake are the icing on the cake. The area's waterways and surrounding mountains provide plenty of opportunity for outdoor adventure.

https://www.balfourcanada.ca/

Outdoor Recreation

Explore Kootenay Lake in a powerboat, sailboat, kayak, or canoe. Renting a houseboat from Kaslo's Shipyard's fleet is another option. Go hiking on groomed trails or wilderness terrain in provincial parks. There are no less than five of these (and one rugged conservancy) nearby, including the stunning Kokanee Glacier Provincial Park.

Boating, sport fishing, swimming, water-skiing, kayaking, canoeing, scuba diving, hiking, mountain & tour biking, ATV touring, golfing, horseback riding, cross-country skiing, snowmobiling, cat-skiing, heli-skiing, paragliding.

Weather	
Average Yearly Rainfall (mm): 698	Average Yearly Snowfall (cm): 188
Highest Average Temperature (c): 25	Lowest Temperature (c): -5

COMMUNITY INFORMATION

Recreational Facilities

Facilities in and around Queens Bay include a 18 hole golf course in Balfour with a winter skating pond, Kokanee Park with playground, annual kite flying demonstration, visitor's centre, hikes, beaches, salmon run, lovely free ferry ride to Crawford Bay, Pilot Bay Lighthouse trail, Proctor Hall with gymnastics.

SILVERY SLOCAN

This circle tour will take you through the villages of Kaslo, New Denver, Silverton, and Slocan, all of whom owe their existence to mining rushes of the early 1890s. You'll see sparkling lakes, boomtown architecture, and abandoned mines. Be sure to visit Sandon, a ghost town that was once the epicentre of mining in the area and still has a few vestiges of its heyday. From Sandon, you can also reach Idaho Peak, where a former forestry lookout offers an unrivaled view of the area.

AINSWORTH & KASLO

Ainsworth Hot Springs is the oldest community on Kootenay Lake. Originally a mining town, it's now much better known for its resort and unique caves — tunnels blasted to increase the water's flow. The resort also has a slightly cooler pool, cold plunge, hotel, and restaurant. Kaslo is home to two national historic sites: city hall, built in 1898, and the SS Moyie, a sternwheeler launched the same year that plied Kootenay Lake for 58 years before being retired and converted into a museum. The Kaslo Jazz Etc. festival is held each August long weekend on a floating stage in Kaslo Bay.

EAST SHORE

The 35-minute voyage from Balfour to Kootenay Bay is often billed, accurately, as the longest free ferry ride in the world. The trip aboard either the MV Osprey 2000 or smaller MV Balfour must also rank as one of the most scenic ferry voyages. The East Shore communities of Crawford Bay, Gray Creek, Riondel are teeming with artisans and shops, and the delightfully eccentric Gray Creek Store, established in 1913, is one of the few places where you can buy a carton of milk and a wood stove at the same time.

SELKIRK LOOP

The International Selkirk Loop – dubbed North America's only multi-national scenic loop – winds through two states, one province, and numerous interesting towns and villages. This 450 km excursion will take you through southeast BC, northeast Washington, and northern Idaho, including Nelson, Salmo, Creston, Newport, Bonners Ferry, Sandpoint, and Priest River. Plenty of recreational opportunities can be found along the way, including fishing, boating, hiking, biking, skiing, and horseback riding.

Geography

Balfour, also known as Balfour Bay, is an unincorporated community in British Columbia, located about 30 kilometres northeast of the city of Nelson and located at the juncture of Kootenay Lake with its West Arm. It is the location of the <u>Kootenay Lake Ferry</u>, which is the longest toll-free vehicle ferry in North America. Mount Loki (2,779m/9,117ft) rises dramatically across Kootenay Lake and is a popular hike for locals. The Selkirks are home to the Goat Range and Kokanee Glacier Provincial Parks. Both parks offer a full range of four season recreational opportunities. Elevation: 1,873'

Population: 459 (2016)

PICTURES















RESOURCES

DANNY SCHELL, Your Kootenay Property Matchmaker: http://kootenaybc.com

Kul Nijjar, Your Kootenay Property Matchmaker: http://KootenayBC.com

Balfour & District - Business & Historic Association: https://www.balfourcanada.ca/

Nelson Chamber of Commerce: https://www.discovernelson.com/chamber-of-commerce/

Regional District of Central Kootenay:

For building permits, land use and planning, fire services, parks and recreation etc.

Waste Disposal: http://www.rdck.ca/EN/main/services/waste-recycling.

Satellite TV Providers:

Shaw: https://www.shaw.ca

Internet

East Shore Internet Society: http://www.eastshoreinternet.ca/

Columbia Wireless: http://columbiawireless.ca/

Telus: https://www.telus.com

Hospital

Kootenay Lake Hospital: https://www.interiorhealth.ca

Victorian Community Health Centre: https://www.interiorhealth.ca

Post Office

Canada Post: https://www.canadapost.ca