
397 PARK AVENUE, PROCTER BC \$449,000





DETAILS

Escape the hustle and bustle of urban life and embrace the tranquility of Kootenay Village in Procter, BC. Nestled within this scenic development lies a prime waterfront lot offering a serene retreat just a halfhour drive from vibrant Nelson, BC. Encompassing .28 acres, this property boasts captivating views of the lake and with services available, providing access to all community amenities. Imagine waking up to the sounds of nature and stepping outside to explore an extensive network of trails, community parks, a Glasshouse, amphitheater, gardens, and a beach park—all within reach of your own backyard. Set against a backdrop of ancient forest, Kootenay Village is a haven for nature enthusiasts, offering sweeping vistas of Kootenay Lake and the Selkirk and Purcell mountain ranges. With regulatory approval for a reduced setback from the water, this lot ensures enhanced privacy, perfect for crafting your dream home away from the chaos of the city. Plus, significant groundwork, including a retaining wall and beach rock shoreline, has already been completed, streamlining the transition to lakeside living. It's time to make the move and experience the peace and beauty of life by the lake.

MLS: 2475151 Size: 0.28 acres Services: community water utility,

sewer, and hydro



TAX ASSESSMENT

PROCTER EAST RD PROCTER

Area-Jurisdiction-Roll: 21-707-02256.132

Sorp, we have no imagery here.

Total value \$353,000

2024 assessment as of July 1, 2023

Land \$353,000

Buildings 50

Previous year value \$352,000

Land \$352,000

Buildings 50

Property information

Year built

Carrie

Description Vacant Residential Less Than 2 Acres

Bedrooms

Baths

Carports

Carages

Land size .28 Acres

First floor area

Second floor area

Basement finish area

Strata area

Building storeys

Cross leasable area

Net leasable area

No.of apartment units

Legal description and parcel ID

STRATA LOT 32, PLAN NES3286, DISTRICT LOT 873.
KOOTENAY LAND DISTRICT, TOGETHER WITH AN
INTEREST IN THE COMMON PROPERTY IN PROPORTION
TO THE UNIT ENTITLEMENT OF THE STRATA LOT AS
SHOWN ON FORM V

PID: 027-785-122

Sales history (last 3 full calendar years)

No sales history for the last 3 full calendar years

Manufactured home

Width

Length

Total area

TITLE

TITLE SEARCH PRINT

2024-02-20, 06:36:50

Requestor: Kul Nijjar

File Reference:

Declared Value \$400000

CURRENT INFORMATION ONLY - NO CANCELLED INFORMATION SHOWN

Title Issued Under

STRATA PROPERTY ACT (Section 249)

Land Title District

NELSON

Land Title Office

NELSON

Title Number

CA7752444

From Title Number

CA7459362

Application Received

2019-09-17

Application Entered

2019-09-25

Registered Owner in Fee Simple

Registered Owner/Mailing Address:

Taxation Authority

Nelson Trail Assessment Area

Description of Land

Parcel Identifier:

027-785-122

Legal Description:

STRATA LOT 32 DISTRICT LOT 873 KOOTENAY DISTRICT STRATA PLAN NES3286
TOGETHER WITH AN INTEREST IN THE COMMON PROPERTY IN PROPORTION TO THE UNIT
ENTITLEMENT OF THE STRATA LOT AS SHOWN ON FORM V

Legal Notations

HERETO IS ANNEXED EASEMENT CA2097461 OVER PART OF DISTRICT LOT 873 EXCEPT PLANS RW 1760, NEP83574, NEP87939 AND NEP88311 SHOWN ON PLAN EPP13055

THIS TITLE MAY BE AFFECTED BY A PERMIT UNDER PART 14 OF THE LOCAL GOVERNMENT ACT, SEE CA9942043

HERETO IS ANNEXED EASEMENT LB270938 OVER PART OF DISTRICT LOT 873 KOOTENAY DISTRICT EXCEPT PLANS RW 1760, NEP83574 AND NEP87939 SHOWN ON PLAN NEP88310

TITLE

TITLE SEARCH PRINT 2024-02-20, 06:36:50 File Reference: Requestor: Kul Nijjar

Declared Value \$400000

Charges, Liens and Interests

Nature: COVENANT Registration Number: LB103260 Registration Date and Time: 2007-08-28 14:10

THE CROWN IN RIGHT OF BRITISH COLUMBIA Registered Owner: REGIONAL DISTRICT OF CENTRAL KOOTENAY

Remarks: INTER ALIA

Nature: STATUTORY BUILDING SCHEME

Registration Number: LB270903

Registration Date and Time: 2009-01-07 14:55 Remarks: INTER ALIA

Nature: COVENANT Registration Number: LB270906 Registration Date and Time: 2009-01-07 14:56

Registered Owner: THE CROWN IN RIGHT OF BRITISH COLUMBIA

Remarks: INTER ALIA

Nature: RENT CHARGE Registration Number: LB270909

Registration Date and Time: 2009-01-07 14:56

Registered Owner: PROCTER WATER UTILITY LIMITED INCORPORATION NO. BC0740642

Remarks: INTER ALIA

Nature: COVENANT LB472661 Registration Number: Registration Date and Time: 2011-07-05 13:38

Registered Owner: REGIONAL DISTRICT OF CENTRAL KOOTENAY

Nature: MORTGAGE CA7752445 Registration Number: Registration Date and Time: 2019-09-17 14:20

Registered Owner: NELSON & DISTRICT CREDIT UNION

Duplicate Indefeasible Title NONE OUTSTANDING

Transfers NONE

Pending Applications NONE

COMMON PROPERTY TITLE

COMMON PROPERTY SEARCH PRINT

File Reference:

2024-02-20, 06:36:50 Requestor: Kul Nijar

"CURRENT INFORMATION ONLY - NO CANCELLED INFORMATION SHOWN"

Land Title District NELSON
Land Title Office NELSON

Common Property Strata Plan NES3286

Transfers NONE

Legal Notations NONE

Charges, Liens and Interests

Nature: UNDERSURFACE RIGHTS

Registration Number: H2350

Registration Date and Time: 1974-02-20 15:21

Registered Owner: HER MAJESTY THE QUEEN IN RIGHT OF THE PROVINCE OF

BRITISH COLUMBIA

Remarks: INTER ALIA

MINES AND MINERALS

TRANSFERRED FROM V18718

PART FORMER LOT 1 PLAN NEP81789

Nature: COVENANT
Registration Number: LB103260

Registration Date and Time: 2007-08-28 14:10

Registered Owner: THE CROWN IN RIGHT OF BRITISH COLUMBIA REGIONAL DISTRICT OF CENTRAL KOOTENAY

Remarks: INTER ALIA

Nature: STATUTORY RIGHT OF WAY

Registration Number: LB103266 Registration Date and Time: 2007-08-28 14:10

Registered Owner: THE CROWN IN RIGHT OF BRITISH COLUMBIA

Remarks: AS TO THAT PART OF THE COMMON PROPERTY INCLUDED IN

PHASE 1 ONLY

Nature: STATUTORY RIGHT OF WAY

Registration Number: LB103267 Registration Date and Time: 2007-08-28 14:10

Registered Owner: PROCTER WATER UTILITY LIMITED INCORPORATION NO. BC0740624

Remarks: AS TO THAT PART OF THE COMMON PROPERTY INCLUDED IN

PHASE 1 ONLY

COMMON PROPERTY TITLE

COMMON PROPERTY SEARCH PRINT

File Reference: Requestor: Kul Nijar

Nature: STATUTORY RIGHT OF WAY

Registration Number: LB215725 Registration Date and Time: 2008-07-02 11:01

Registered Owner: TELUS COMMUNICATIONS INC. INCORPORATION NO. A55547

Remarks: AS TO THAT PART OF THE COMMON PROPERTY INCLUDED IN

PHASE 1 ONLY

Nature: PRIORITY AGREEMENT

Registration Number: LB270888 Registration Date and Time: 2009-01-07 14:55

GRANTING LB270887 PRIORITY OVER LB118926, A Remarks:

MORTGAGE REGISTERED ON THE TITLE OF THE STRATA

LOTS

PRIORITY AGREEMENT Nature:

Registration Number: LB270889

Registration Date and Time: 2009-01-07 14:55

Remarks: GRANTING LB270887 PRIORITY OVER LB262808 AND

> LB262809, A MORTGAGE AND ASSIGNMENT OF RENTS REGISTERED ON THE TITLE OF THE STRATA LOTS

Nature: STATUTORY RIGHT OF WAY

Registration Number: LB270904 Registration Date and Time:

2009-01-07 14:55

THE CROWN IN RIGHT OF BRITISH COLUMBIA Registered Owner:

AS TO THAT PART OF THE COMMON PROPERTY INCLUDED IN Remarks:

PHASE 2 ONLY

STATUTORY RIGHT OF WAY Nature:

Registration Number: LB270905

Registration Date and Time: 2009-01-07 14:55

THE CROWN IN RIGHT OF BRITISH COLUMBIA Registered Owner:

Remarks: AS TO THAT PART OF THE COMMON PROPERTY INCLUDED IN

PHASE 2 ONLY

STATUTORY RIGHT OF WAY Nature:

Registration Number: LB270934 Registration Date and Time: 2009-01-07 14:57

Registered Owner: THE CROWN IN RIGHT OF BRITISH COLUMBIA

Remarks: PART ON PLAN NEP88309

Miscellaneous Notes: NONE

Title Number: NES3286

2024-02-20, 06:36:50



PROPERTY DISCLOSURE STATEMENT STRATA TITLE PROPERTIES – BARE LAND STRATA

PAGE 1 of 10 PAGES



Date of disclosure: February 19 2024				
The following is a statement made by the Seller concerning the prope	rty or Strata	a Lot located	at:	
ADDRESS/STRATA LOT #: 397 PARK AVENUE F	rocter	вс	V1L 0B6 (the	"Strata Lot"
THE PROPERTY CONTAINS THE FOLLOWING BUILDINGS: Principal Residence Residence(s) Barn(s) Other Building(s) Please describe BARE LAND		Shed(s)		
THE SELLER IS RESPONSIBLE for the accuracy of the answers on this Property disclosure statement and where uncertain should reply "Do Not			HOULD INITIAL PRIATE REPLIES.	
Know." This Property disclosure statement constitutes a representation under any Contract of Purchase and Sale if so agreed, in writing, by the seller and the buyer. "Strata Lot" is defined as the bare land strata lot (and all buildings thereon), including related limited common property, being purchased. "Common Property" includes buildings or spaces accessible to all owners. "Development" is defined as the land upon which the Strata Lot, all other strata lots and Common Property are situated, the Strata Lot, all other strata lots and Common Property.	YES	NO	DO NOT KNOW	DOES NOT APPLY
1. LAND				
A. Are you aware of any past or present underground oil storage tank(s) in or on the Strata Lot?		✓		
B. Are you aware of any existing tenancies of the Strata Lot, written or oral?		✓		
C. Are you aware of any current or pending local improvement levies/ charges?		✓		
D. Are you aware of any pending litigation or claim affecting the Development or the Strata Lot from any person or public body?		✓		
E. Are you aware of any encroachments, unregistered easements or unregistered rights-of-way affecting the Strata Lot or the Common Property?		✓		
F. Is there a survey certificate available for the Strata Lot?			✓	
G. Have you received any other notice or claim affecting the Strata Lot from any person or public body?		✓		

DI IVED/C INITIAL C

BUYER'S INITIALS

VIOV CASA

SELLER'S INITIALS

COPYRIGHT BC REAL ESTATE ASSOCIATION

February 19 2024 PAGE 2 of 10 PAGES

DATE OF DISCLOSURE

ADDRESS/STRATA UNIT #: 397 PARK AVENUE	Procter	BC	V1L 0B6	
2. SERVICES respecting the Strata Lot	YES	NO	DO NOT KNOW	DOES NOT APPLY
A. Please indicate the water system(s) the Strata Lot uses: ✓ A water provider supplies my water (e.g., local government, private utility ☐ I have a private groundwater system (e.g. well, cisterns and other diversions) ☐ I have a shared groundwater system (e.g. well, cisterns and other diversions) ☐ Water is diverted from a surface water source (e.g., creek or lake) ☐ Strata Owned/Operated ☐ Not connected Other				
B. If you indicated in 2A that the Strata Lot has a private groundwater or private surface water system, you may require a water licence issued by the provincial government.				
(i) Do you have a water licence for the Strata Lot already?			✓	
(ii) Have you applied for a water licence and are awaiting response?			✓	
C. Are you aware of any problems with the water system serving the Strata Lot?		✓		
D. Are records available regarding the quality of the water available (such as geochemistry and bacteriological quality, water treatment installation/maintenance records) for the Strata Lot?			✓	
E. Are records available regarding the quantity of the water available (such as pumping test or flow tests) for the Strata Lot?			✓	
F. Indicate the sanitary sewer system the Strata Lot is connected to: Municipal				
G. Are you aware of any problems with the sanitary sewer system serving the Strata Lot?		✓		
H. Are there any current service contracts for Strata Lot services (i.e., septic removal or maintenance)?		✓		
If the system serving the Strata Lot is septic or lagoon and installed after May 31, 2005, are maintenance records available?				✓

BUYER'S INITIALS

BC1010 NOV 2023

SELLER'S INITIALS

COPYRIGHT BC REAL ESTATE ASSOCIATION

© 2023, British Columbia Real Estate Association ("BCREA"). All rights reserved. This form was developed by BCREA for the use and reproduction by BC REALTORS* and other parties authorized in writing by BCREA. Any other use or reproduction is prohibited except with prior written consent of BCREA. This form is not to be altered when printing or reproducing the standard pre-set portion. BCREA bears no liability for your use of this form.



February 19 2024 PAGE 3 of 10 PAGES

DATE OF DISCLOSURE

ADDRESS/STRATA UNIT #: 397 PARK AVENUE	Procter	вс	V1L 0B6	
3. SERVICES respecting the Common Property	YES	NO	DO NOT KNOW	DOES NOT APPLY
A. Please indicate the water system(s) the Strata Lot uses: A water provider supplies my water (e.g., local government, private utility I have a private groundwater system (e.g., well, cisterns and other diversions) I have a shared groundwater system (e.g., well, cisterns and other diversions) Water is diverted from a surface water source (e.g., creek or lake) Strata Owned/Operated Not connected Other			KNOW	ATTL
B. If you indicated in 3A that the Common Property has a private groundwater or private surface water system, you may require a water licence issued by the provincial government.				
(i) Does the Strata Corporation have a licence already? (ii) Has the Strata Corporation applied for a water licence and are awaiting response?	✓			
C. Are you aware of any problems with the water system serving the Common Property?		✓		
D. Are records available regarding the quality of the water available (such as geochemistry and bacteriological quality, water treatment installation/maintenance records) for the Common Property?			✓	
E. Are records available regarding the quantity of the water available (such as pumping test or flow tests) for the Common Property?			✓	
F. Please indicate the water system(s) the Common Property is connected to: ☐ Municipal Strata System ☐ Septic ☐ Lagoon ☐ Not connected Other				
G. Are you aware of any problems with the sanitary sewer system serving the Common Property?			✓	
H. Are there any current service contracts for Common Property services (i.e., septic removal or maintenance)?			✓	
If the system serving the Common Property is septic or lagoon and installed after May 31, 2005, are maintenance records available?			✓	

BUYER'S INITIALS

MSV ANRCASH

COPYRIGHT BC REAL ESTATE ASSOCIATION

BC1010 NOV 2023



February 19 2024 PAGE 4 of 10 PAGES

DATE OF DISCLOSURE

ADDRESS/STRATA UNIT #: 397 PARK AVENUE	Procter	BC V1L 0B6			
4. BUILDING respecting the Strata Lot	YES	NO	DO NOT KNOW	DOES NOT APPLY	
A. To the best of your knowledge, are the exterior walls of any Building on the Strata Lot insulated?				✓	
B. To the best of your knowledge, are the ceilings of all Buildings on the Strata Lot insulated?				✓	
C. To the best of your knowledge, have the Buildings on the Strata Lot ever contained any asbestos products?				1	
D. Has a final building inspection for the Buildings on the Strata Lot been approved or a final occupancy permit been obtained?				✓	
 E. Has the fireplace, fireplace insert, or wood stove installation in the Strata Lot been approved: (i) by local authorities? (ii) by a WETT certified inspector? 				~	
F. (i) Have the Buildings on this Strata Lot been previously occupied?				✓	
(ii) Are you the "owner developer" as defined in the Strata Property Act?		✓			
G. Does the Strata Lot have any equipment leases or service contracts (e.g. security systems, water purification, etc.)?			✓		
H. Are you aware of any additions or alterations made to the Strata Lot in the last sixty days?		✓			
I. Are you aware of any additions or alterations made to the Strata Lot without a required permit and final inspection: (e.g., building, electrical, gas, etc.)?		✓			
J. Are you aware of any structural problems with any of the buildings on the Strata Lot?		✓			
K. Are you aware of any problems with the heating and/or central air conditioning system for the Strata Lot?		✓			
L. Are you aware of any moisture and/or water problems in the walls, basement or crawl space of any Buildings on the Strata Lot?		✓			
M. Are you aware of any damage to the Strata Lot due to wind, fire or water?		✓			
N. Are you aware of any infestation or unrepaired damage to any Building on the Strata Lot by insects, rodents or bats?		✓			
O. Are you aware of any roof leakage or unrepaired roof damage to any Building on the Strata Lot? (Age of roof if known years)		✓			
P. Are you aware of any problems with the electrical or gas system of the Strata Lot?		✓			
Q. Are you aware of any problems with the plumbing system of the Strata Lot?		✓			

BUYER'S INITIALS

BC1010 NOV 2023

SELLER'S INITIALS

COPYRIGHT BC REAL ESTATE ASSOCIATION

February 19 2024 PAGE 5 of 10 PAGES

DATE OF DISCLOSURE

ADDRESS/STRATA UNIT #: 397 PARK AVENUE	Procter	BC V1L 0B6		
4. BUILDING Respecting the Strata Lot (continued)	YES	NO	DO NOT KNOW	DOES NOT APPLY
R. Are you aware of any problems with the swimming pool and/or hot tub on the Strata Lot?				✓
S. Does the Strata Lot contain unauthorized accommodation?		✓		
T. Are you aware of any additions, alterations or upgrades made to the Strata Lot that were not installed by the original developer?		✓		
U. Are there any agreements under which the owner of the Strata Lot assumes responsibility for the installation and/or maintenance of alterations to the Strata Lot?		✓		
V. Was this Strata Lot constructed by an "owner builder," as defined in the <i>Homeowner Protection Act</i> , within the last 10 years? If yes, attach required Owner Builder Disclosure Notice.			✓	
W. Is this Strata Lot or related Common Property covered by home warranty insurance under the <i>Homeowner Protection Act</i> ?			✓	
X. Is there a current "EnerGuide for Houses" rating number available for this Strata Lot? If so, what is the rating number? When was the energy assessment report prepared?			✓	
5. BUILDING respecting the Common Property				
A. To the best of your knowledge, are the exterior walls of all Buildings on the Common Property insulated?				/
B. To the best of your knowledge, are the ceilings of all Buildings on the Common Property insulated?				/
C. To the best of your knowledge, have the Buildings on the Common Property ever contained any asbestos products?				✓
D. Has a final building inspection for the Buildings on the Common Property been approved or a final occupancy permit been obtained?				✓
 E. Has the fireplace, fireplace insert, or wood stove installation been approved: (i) by local authorities? (ii) by a WETT certified inspector? 				~
F. Does the Common Property have any equipment leases or service contracts (e.g. security systems, water purification, etc.)?				✓
G. Are you aware of any additions or alterations made to the Common Property in the last sixty days?		✓		
H. Are you aware of any additions or alterations made to the Common Property without a required permit and final inspection (e.g., building, electrical, gas, etc.)?		✓		
		$\overline{}$		<u> </u>

BUYER'S INITIALS

SELLER'S INITIALS

COPYRIGHT BC REAL ESTATE ASSOCIATION

© 2023, British Columbia Real Estate Association ("BCREA"). All rights reserved. This form was developed by BCREA for the use and reproduction by BC REALTORS* and other parties authorized in writing by BCREA. Any other use or reproduction is prohibited except with prior written consent of BCREA. This form is not to be altered when printing or reproducing the standard pre-set portion. BCREA bears no liability for your use of this form.

February 19 2024 PAGE 6 of 10 PAGES

DATE OF DISCLOSURE

ADDRESS/STRATA UNIT #:	397 PARK AVENUE	Procter	BC	V1L 0B6	
5. BUILDING Respecting the Comm	on Property (continued)	YES	NO	DO NOT KNOW	DOES NOT APPLY
I. Are you aware of any structural the Common Property?	problems with any of the buildings in	1			✓
J. Are you aware of any problems conditioning system for the Cor	_				✓
K. Are you aware of any moisture	and/or water problems in the walls, Buildings on the Common Property?				
	o the Common Property due to wind,				✓
M. Are you aware of any infestatio Common Property by insects, re					✓
N. Are you aware of any roof leaka Building on the Common Prope (Age of roof if known	-	,			✓
O. Are you aware of any problems the Common Property?	with the electrical or gas system of		√		
P. Are you aware of any problems Common Property?	with the plumbing system of the		✓		
Q. Are you aware of any problems tub on the Common Property?	with the swimming pool and/or hot				✓
R. Does the Common Property co	ntain unauthorized accommodation?		✓		
	alterations or upgrades made to the at installed by the original developer?		✓		
T. Is the Common Property covere the Homeowner Protection Act?	ed by home warranty insurance under	-		✓	
· -	er which the owner of the Strata Lot installation and/or maintenance of perty?			~	
V. Is there a current "EnerGuide for the Common Property? If so, what is the rating number When was the energy assessme		r		~	
6. STRATA CORPORATION GOVERNA	ANCE MATTERS				
A. Are you aware of any pet restric	ctions?		✓		
B. Are you aware of any rental res	trictions?		✓		
C. Are you aware of any age restri	ctions?		✓		
			W	500	rik Cash

BUYER'S INITIALS

BC1010 NOV 2023

SELLER'S INITIALS

COPYRIGHT BC REAL ESTATE ASSOCIATION

© 2023, British Columbia Real Estate Association ("BCREA"). All rights reserved. This form was developed by BCREA for the use and reproduction by BC REALTORS® and other parties authorized in writing by BCREA. Any other use or reproduction is prohibited except with prior written consent of BCREA. This form is not to be altered when printing or reproducing the standard pre-set portion. BCREA bears no liability for your use of this form.



February 19 2024 PAGE 7 of 10 PAGES

DATE OF DISCLOSURE

	YES	NO	DO NOT KNOW	DOES NOT APPLY
IS		✓		
		✓		
		✓		
		✓		
t?		✓		
		Telepho	one (250) 352	2-3581
YES	NO			
✓		listing ager	nt	
✓		listing ager	nt	
✓		listing ager	nt	
/		listing agent		
✓		listing age	nt	
	✓			
✓		listing age	nt	
	✓			
✓		listing age	nt	
✓		listing agei	nt	
	rent t? Time Sha Bare Lan	YES NO	Telepho Teleph	YES NO KNOW And

BC1010 NOV 2023

BUYER'S INITIALS

SELLER'S INITIALS

COPYRIGHT BC REAL ESTATE ASSOCIATION

CREA WEBForms®

February 19 2024 PAGE 8 of 10 PAGES DATE OF DISCLOSURE ADDRESS/STRATA UNIT #: BC V1L 0B6 397 PARK AVENUE Procter 6. STRATA CORPORATION GOVERNANCE MATTERS (continued) M. What is the monthly strata fee? \$ 160 DO **DOES** DO **DOES** YES NO NOT NOT YES Does this monthly fee include: NO NOT NOT KNOW APPLY KNOW APPLY Management? Recreation? Heat? Cable? Hot Water? Gardening? Gas Fireplace? Caretaker? Garbage? Water? Sewer? Other? N. (i) Number of Strata Lot parking stalls included NA and specific numbers _ NA (c) Rented? ☐ (a) Limited Common Property? ☐ (b) Common Property? ☐ (d) Long Term Lease? (e) Other? O. (i) Storage Locker? Yes **✓** No Number(s) ___ (ii) Are these: (a) Limited Common Property? ☐ (b) Common Property? (c) Rented? ☐ (d) Long Term Lease? (e) Other? DO NOT **DOES NOT** 7. GENERAL YES NO **KNOW APPLY** A. Are you aware if the Strata Lot, or any other Strata Lot, or the Development has been used to grow cannabis (other than as permitted by law) or to manufacture illegal substances? B. Are you aware of any latent defect in respect of the Development? For the purposes of this question, "latent defect" means a defect that cannot be discerned through a reasonable inspection of the Development that renders the Development: (a) dangerous or potentially dangerous to occupants; or (b) unfit for habitation. C. Are you aware of any existing or proposed heritage restrictions affecting the Development (including the Development being designated as a "heritage site" or as having "heritage value" under the Heritage Conservation Act or municipal legislation)? D. Are you aware of any existing or proposed archaeological restrictions affecting the Development (including the Development being designated as an archaeological site or as having archaeological value under applicable law)?

BC1010 NOV 2023 COPYRIGHT BC REAL ESTATE ASSOCIATION

BUYER'S INITIALS

SELLER'S INITIALS

February 19 2024 PAGE 9				
DATE OF DISCLOSURE				
ADDRESS/STRATA UNIT #: 397 PARK AVENUE	Procter	вс	V1L 0B6	
7. GENERAL (continued)	YES	NO	DO NOT KNOW	DOES NOT APPLY
E. To the best of your knowledge, has the Strata Lot been tested for radon? (i) If yes, was the most recent test: □ short term or □ long term (more than 90 days) Level: □ □ bq/m3 □ pCi/L on □ date of test (DD/MM/YYY)			1	
F. Is there a radon mitigation system in the Strata Lot?			✓	
(i) If yes, are you aware of any problems or deficiencies with the radon mitigation system in the Strata Lot?				
G. To the best of your knowledge, has the Common Property been tested for radon? (i) If yes, was the most recent test: short term or long term (more than 90 days) Level: bq/m3 pci/L on date of test (DD/MM/YYY)			~	
H. Is there a radon mitigation system in the Common Property?			✓	
(i) If yes, are you aware of any problems or deficiencies with the radon mitigation system in the Common Property?				

8. ADDITIONAL COMMENTS AND/OR EXPLANATIONS (Use additional pages if necessary)

BUYER'S INITIALS

BCREA bears no liability for your use of this form.

SELLER'S INITIALS

COPYRIGHT BC REAL ESTATE ASSOCIATION

EXPENSES

Property Taxes:

2023 \$1412.33



Water Utility:

2023 \$840 / year



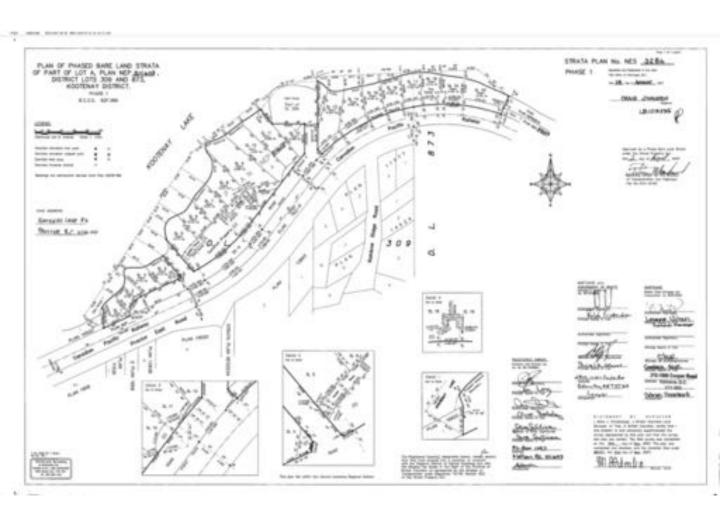
Sewer:

2023 \$595 approx. / year

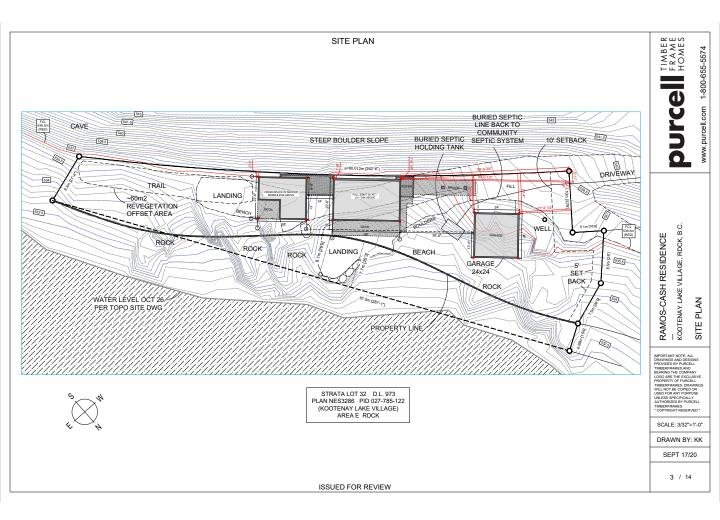


^{*}Buyers must do their own due diligence of services/utilities availability and the connection/installation costs involved.

STRATA PLAN



SITE PLAN



EXTERIOR PLAN





LTSA MAP





RDCK MAP



Area of Interest (AOI) Information

Area: 0.3 acres

Feb 20 2024 16:11:36 Eastern Standard Time



RDCK REPORT

Cadastre - Legal Parcels

	Folio	PID	Site Address	Actual Use	Plan Number
1	707.02256.132	027-785-122	397 PARK AVE, PROCTER	Vacant Residential Less Than 2 Acres	NES3286
#	LTO Number	Lot	Block	District Lot	Land District
1	CA7752444	32	-	873	KOOTENAY

#	Legal Long	Lot Size	Lot Description	Area(acres)
1	STRATA LOT 32, PLAN NES3286, DISTRICT LOT 873, KOOTENAY LAND DISTRICT, TOGETHER WITH AN INTEREST IN THE COMMON PROPERTY IN PROPORTION TO THE UNIT ENTITLEMENT OF THE STRATA LOT AS SHOWN ON FORM V	.28	ACRES	0.30

Addressing

	Full Address	Unit	Number	Street Name	Street Type	Community	Count
1	397 PARK AVE	-	397	PARK	AVE	Procter	1

Electoral Areas

#	Area Name	Director	Area(acres)
1	Electoral Area E	Cheryl Graham	0.30

Fire Service Areas

#	Bylaw	Department	Area(acres)
1	1158	HARROP	0.30

Official Community Plan

	•	Bylaw	Class	Class Description	Legend	Area(acres)
1		2260	RS	Suburban Residential	Suburban Residential	0.30

The mapping information shown are approximate representations and should be used for reference purposes only.

SUMMARY

PROCTER EAST RD Rural BC

NESS286

OCP, RS - Suburban Residential, not in ALR

Panel

OCP, RS - Suburban Residential, not in ALR



Year Built	89	Structure
Lot Size	34	Bedrooms
Bathrooms		Dimensions
Max Elev.	529.73 m	Min Dev.
Floor Area		Walk Score
Transit Street	772	Append Trees

Structure	VACANT RESIDENTIAL LESS THAN 2 ACRES
Bedrooms	0
Dimensions	9.00
Min Elev.	533,74 m
Walk Score	(*)
Annual Trees	41.455.51

ASSESSMENT			
	2025		2024
Building	90	2.5	90
Land	\$352,000	+ 0.28	\$353,000
Total	\$352,000	◆ G28	\$353,000

APPRECIATION			
	Dute	(5)	% Growth
Assessment	2024	\$353,000	· 11.75
Sales History	13/09/2019	\$400,000	★ -57,7
	24/04/2019	\$486,000	♦ -22.24
	83 (84 C) 880	direct coop	

DEVE	COPMI	FMT	APPLICA	TIMMS

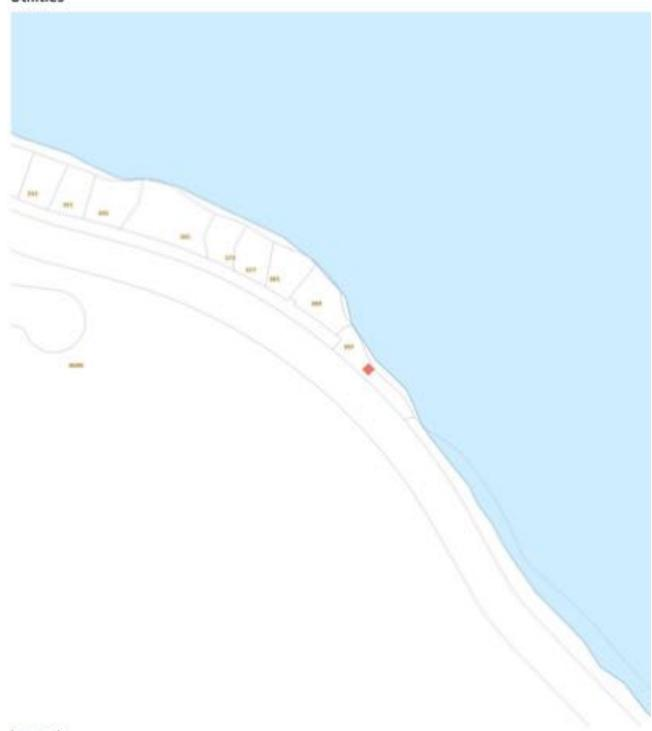
SCHOOL CATCHMENT

	Elementary	Middle	Secondary
Catchment	Redish	Talalgar	Crawford Day
School District	50 8	50 8	508
Grades	K - 7	6-8	K - 12

The enclosed information, while deemed to be correct, is not guaranteed.

UTILITIES MAP

Utilities




Legend





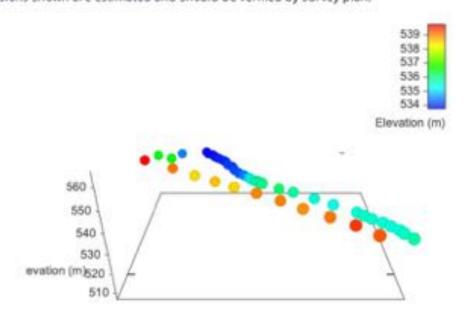




ELEVATION

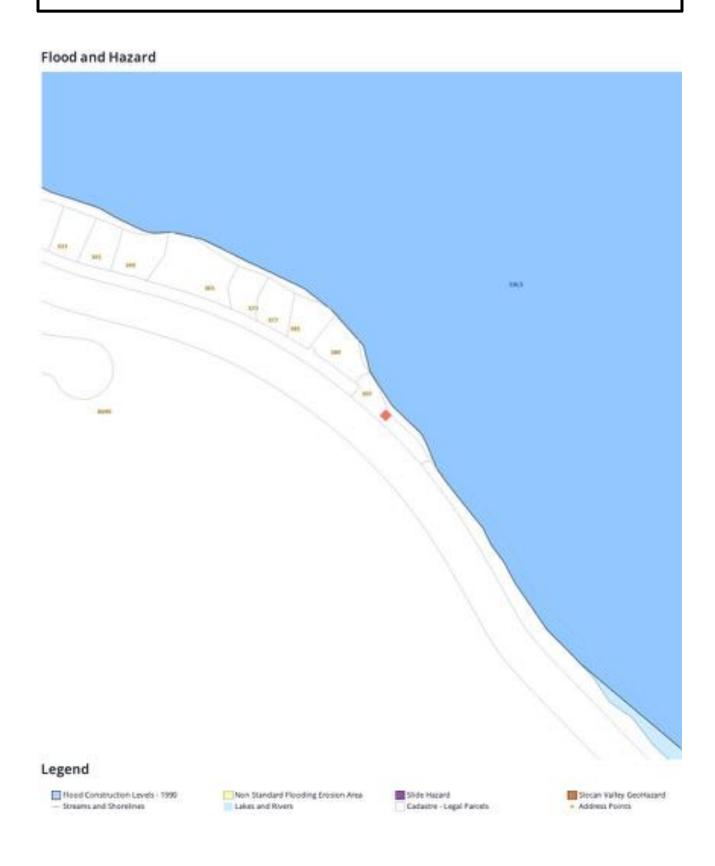


The lot dimensions shown are estimated and should be verified by survey plan.



Max Elevation: 539.73 m | Min Elevation: 533,74 m | Difference: 6.00 m

FLOOD MAP



ZONING

Land Use

Subject Property Designation Summary

Datasource	Subject Property Designation
Zoning	Not Applicable
Official Community Plan	RS - Suburban Residential
Neighbourhood Community Plan	Not Applicable
Agricultural Land Reserve	Status: Not in Agricultural Land Reserve
StatsCan CMA/CA, 2021	Census Subdivision Name: Central Kootenay E Census Metropolitan Area/Census Agglomeration: Nelson Census Subdivision Type: Census subdivision within census agglomeration having no census tracts
Floodplain Data	Status: Not in Floodplain

Suburban Residential (RS) Policies


The Regional Board:

Directs that the principal use shall be single detached or duplex dwellings.

Supports medium density residential development with lot sizes for subdivision purposes being determined by the level of available or proposed servicing, with density increasing with the provision of community water and/or waste water disposal.
 Encourages cluster housing development based on examination of the criteria set out in

General Residential policies.

Encourages directing development of this type to municipalities or existing or proposed residential nodes where infrastructure services are available or can be provided.



COMMUNITY INFORMATION

Туре	Centre	Distance (km)	Driving Time
	Rosemont Elementary School	700m	2 min
School	Hume Elementary School	3.5	7 min
SCHOOL	LV Rogers Secondary	3.9	7 min
	Trafalgar Middle School	1.3	3 min
Champing	Baker Street Shopping (downtown)	1.7	4 min
Shopping	Chahko-Mika Mall	2.9	6 min
A : was a set	West Kootenay Regional Airport, Castlegar	40.7	30 min
Airport	Trail Regional Airport	77.3	1 hr
	Kelowna, BC	345	4 hr 7 min
	Kaslo, BC	71.4	1 hr 5 min
Major Cities	Spokane, WA	238	3 hr 2 min
Major Cities	Cranbrook, BC	229	2 hr 36 min
	Calgary, AB	613	6 hr 43 min
	Vancouver, BC	658	7 hr 35 min
Hannital/	Kootenay Lake Hospital	2.4	5 min
Hospital/ Medical Centre	Nelson Health Centre	1.7	4 min
Medical Cellife	Kootenay Boundary Regional Hospital, Trail	70	54 min
Dentist	Kootenay Lake Dental Clinic, Nelson	54.1	51 min
Dentist	Nelson Ave Dental Clinic, Nelson	51.8	45 min
Library	Nelson Public Library	1.6	3 min

Nelson

Nelson is surrounded by the rugged Selkirk Mountains and sits on the shores of the West Arm of Kootenay Lake. Nelson has earned a reputation as a cultural centre. The downtown area is packed with good restaurants, cafes, coffee houses, local shops, small art galleries, the restored Capitol Theatre (a regional hub for the performing arts) and impromptu theatre venues. The city is about forty-five minutes away from the site of the annual Shambhala Music Festival, an internationally known artistic music festival held in August at the Salmo River Ranch. It is also home to the Whitewater Ski Resort and the Nelson Brewing Company (a regional microbrewery). The area's waterways and surrounding mountains provide plenty of opportunity for outdoor adventure.

Weather	
Average Yearly Rainfall (mm): 756	Average Yearly Snowfall (cm): 173.2
Average Highest Temperature (c): 27	Average Lowest Temperature (c): -5

COMMUNITY INFORMATION

Harrop-Procter

Harrop-Procter is located approximately 31 km (19 miles) north-east of Nelson across the West Arm of Kootenay Lake from Balfour.

Harrop-Procter refers to an area of land that borders the east side of West Arm Provincial Park and Kootenay Lake in the east containing the two small villages of Harrop and Procter. The two communities are about 7 km (4 miles) apart from each other with a main road that connects the two called the Harrop-Procter Hwy.

Procter

Procter was originally called 'Procter's Landing' in 1891 after Thomas G. Procter erected a fishing lodge on Kootenay Lake. During the 1900's, the community prospered with sawmills, hotels, the CPR Railway and served as a destination point for holiday travellers coming from Nelson aboard the CPR steamer, M.V. Nasookin. The last major employer Kootenay Water Transport Company closed in 1977 and Procter is now a retirement and cottage community.

Festivals and Events

Kootenay Storytelling Festival

Taking place annually in Procter every July, the Kootenay Storytelling Festival brings together with a number of people orating about the rich history of the Kootenay Region. The Kootenay Storytelling Festival includes a free garden tour through Harrop-Procter.

Harrop Harvest Festival

The Harrop Harvest Festival occurs in mid-September and is held at the Harrop Hall located at 6066 McConnell Road. The festival encompasses a number of vendors selling fresh-baked goods, handicrafts, canned goods plus fresh fruits and vegetables. Other entertainment includes musicians, games and prizes.

Recreation

West Arm Provencial Park

For exploring around the Harrop-Procter area, there is West Arm Provincial Park, the site of a number of small isolated beaches located on the south shore only accessed by water. The park has a number of areas for wilderness camping, great swimming and areas of 'old-growth' forest.

Lasca Creek Trail

There is a non-maintained hike that follows a heritage trail up Lasca Creek. You have to be well prepared for encounters with grizzlies who reside in the ideal bear habitats of Lasca Creek and West Arm Provincial Park.

Eco-Tourism

Today Harrop is similar to Procter economically serving as an eco-tourism destination for private solitude, spirituality and inspiration. The communities both are centres for artists to come together producing a number of unique works that are displayed in the shops throughout the West Arm of the Kootenay Lake area.

HARROP CABLE FERRY



The Harrop ferry runs across Kootenay River, on Highway 3A, 24.5 kilometres northeast of Nelson and 8 kilometres west of Balfour to the communities of Harrop and Procter (on the south bank). Ferry capacity is 24 vehicles and 98 passengers.

Service hours:

On demand, 24 hours

Crossing Time: 5 minutes

Safety Information:

https://www2.gov.bc.ca/gov/content/transportation/passenger-travel/water-travel/inland-ferries/safety-information

PICTURES













RESOURCES

Kul Nijjar, Your Kootenay Property Matchmaker: http://kootenaybc.com

City of Nelson: https://www.nelson.ca/

For building permits, land use and planning, fire services, parks and recreation etc. inside of the

City of Nelson limits

Harrop-Procter: http://www.ourbc.com/travel_bc/bc_cities/bc_rockies/harrop_procter.htm

Harrop Cable Ferry: https://www2.gov.bc.ca/gov/content/transportation/passenger-

travel/water-travel/inland-ferries/harrop-cable-ferry

Nelson and Area Guide: https://www.discovernelson.com

Regional District of Central Kootenay: http://www.rdck.ca/

For building permits, land use and planning, fire services, parks and recreation etc. outside of the

City of Nelson limits

Waste Management: https://www.nelson.ca/368/Waste

Water Analysis: https://www.nelson.ca/374/Water

Health Care/Hospital:

Kootenay Lake Hospital: 250-352-3111: Monday - Friday: 8am-4pm

Emergency: 911: 24 Hour

TV Providers:

Shaw: https://www.shaw.ca/tv/satellite-tv Nelson Cable: https://www.nelsoncable.com/

Telus: https://www.nelsoncable.com/

Internet

Shaw: https://www.shaw.ca

Columbia Wireless: http://columbiawireless.ca/

Telus: https://www.telus.com

Post Office

Canada Post: https://www.canadapost.ca