
# 317 BRENNAND STREET, KASLO BC \$820,000






# **DETAILS**

This unique property in Kaslo offers an exceptional opportunity with three self-contained suites: two onebedroom suites and one twobedroom suite. Situated on nearly an acre of land just within the Village boundaries, it boasts scenic views of Kootenay Lake and the natural charm of Macdonald Creek running through the property. Each suite features its own deck, perfect for enjoying the outdoor beauty. The fully serviced property ensures convenience and ease of living, making it ideal for those looking to invest in a home with mortgage helper potential or for three couples seeking shared ownership. The expansive land provides ample space and privacy, enhancing the overall appeal of this versatile property. In addition to the comfortable living spaces, the property includes a large detached shop/garage, offering abundant storage or workshop space, and an attached shop/storage area for added functionality. This combination of features makes it not only a great investment but also a wonderful place to call home. Whether you envision it as a residence with income potential or a shared property among friends or family, this Kaslo home caters to a variety of needs, blending practical amenities with the serene beauty of the Kootenays.

MLS: 2478147 Size: 0.91 acres Services: municipal water, septic tank & field, and hydro



# TAX ASSESSMENT



Property information

Year built

**Building storeys** 

Cross leasable area

Net leasable area

No.of apartment units

The information in this report is provided for your information and convenience. If the information has been altered for any reason from the format in which it was originally received verification may be required by BC Assessment, in any case of doubt, the official BC Assessment records shall prevail.

#### 317 BRENNAND ST KASLO

Area-Jurisdiction-Roll: 21-786-03369.500



Total value	\$783,000	
2024 assessment as of Ju	ly 1, 2023	
Land	\$139,000	
Buildings	\$644,000	
Previous year value	\$666,000	
Land	\$114,000	
Buildings	\$552,000	

LOT 1, PLAN NEP18506, DISTRICT LOT 874, KOOTENAY

Legal description and parcel ID

Total area

Description	2 STY house - Standard
Bedrooms	4
Baths	3.
Carports	c
Carages	
Land size	.913 Acres
First floor area	1,664
Second floor area	816
Basement finish area	
Strata area	

1965

LAND DISTRICT, EXCEP	T PLAN NEP83161
PID: 014-641-887	
Sales history (last 3 full	calendar years)
May 6, 2021	\$440,000
Manufectured home	
Width	

# TITLE

TITLE SEARCH PRINT 2024-06-12, 06:01:30

File Reference: Requestor: Kul Nijar

Declared Value \$440000

"CURRENT INFORMATION ONLY - NO CANCELLED INFORMATION SHOWN"

Land Title District NELSON
Land Title Office NELSON

Title Number CA9087677 From Title Number CA7424569

Application Received 2021-06-10

Application Entered 2021-06-22

Registered Owner in Fee Simple

Registered Owner/Mailing Address:

AS TO AN UNDIVIDED 51/100 INTEREST AS JOINT TENANTS

Registered Owner/Mailing Address:

AS TO AN UNDIVIDED 49/100 INTEREST

Taxation Authority Nelson Trail Assessment Area

Description of Land

Parcel Identifier: 014-641-887

Legal Description:

LOT 1 DISTRICT LOT 874 KOOTENAY DISTRICT PLAN 18506 EXCEPT PLAN NEP83161

Legal Notations NONE

Charges, Liens and Interests

Nature: EASEMENT Registration Number: 19415D

Registration Date and Time: 1932-09-27 14:20 Remarks: INTER ALIA

PART PLAN 19415D

APPURTENANT TO LANDS AS THEREIN SET OUT

Title Number: CA9087677 TITLE SEARCH PRINT Page 1 of 2

## TITLE

TITLE SEARCH PRINT 2024-06-12, 06:01:30

File Reference: Requestor: Kul Nijar

Declared Value \$440000

Nature: EASEMENT Registration Number: XC19698

Registration Date and Time: 1989-08-28 12:53 Remarks: PART PLAN 18507

> APPURTENANT TO PARCEL 1 (SEE 115571I) OF PARCEL A (SEE 21340I) DISTRICT LOT 874 KOOTENAY DISTRICT

EXCEPT PART IN PLAN 18506

Nature: MORTGAGE Registration Number: CA9087678 Registration Date and Time: 2021-06-10 15:49

Registered Owner: COMPUTERSHARE TRUST COMPANY OF CANADA

INCORPORATION NO. A-52313

Nature: STATUTORY RIGHT OF WAY

Registration Number: CB1058606
Registration Date and Time: 2023-12-04 13:25
Registered Owner: FORTISBC INC.

INCORPORATION NO. PA-0000087

Nature: PRIORITY AGREEMENT

Registration Number: CB1058607 Registration Date and Time: 2023-12-04 13:25

Remarks: GRANTING CB1058606 PRIORITY OVER CA9087678

Duplicate Indefeasible Title NONE OUTSTANDING

Transfers NONE

Pending Applications NONE



### PROPERTY DISCLOSURE STATEMENT RESIDENTIAL

PAGE 1 of 4 PAGES



Date of disclosure: June 12 2024

The following is a statement made by the Seller concerning the premises located at:

vocuso (the "Premises") ADDRESS: 317 Brennand St. KARLO THE SELLER IS RESPONSIBLE for the accuracy of the answers on this THE SELLER SHOULD INITIAL THE APPROPRIATE REPUIES. Property Disclosure Statement and where uncertain should reply 'Do Not. Know." This Property Disclosure Statement constitutes a representation DOES NOT DO NOT NO under any Contract of Purchase and Sale if so agreed, in writing, by the YES KNOW APPLY Seller and the Buyer.

#### 1.LAND

A. Are you aware of any encroachments, unregistered easements or unregistered rights-of-way?	9-5n
B. Are you aware of any existing tenancies, written or oral?	an m
C. Are you aware of any past or present underground oil storage tank(s) on the Premises?	8 5 m 3m
D. Is there a survey certificate available?	E E
Are you aware of any current or pending local improvement levies/ charges?	M. San
Have you received any other notice or claim affecting the Premises from any person or public body?	the ser

#### 2. SERVICES

DW DW	se indicate the water system(s) the Premises use; water provider supplies my water (e.g., local government, risute utility have a private groundwater system (e.g., well) later is diverted from a surface water source (e.g., creek or lake) of connected	MM		
or pri	indicated in 2.A, that the Premises have a private groundwater ivate surface water system, you may require a water licence d by the provincial government.		MM	
(i) Dr	you have a water licence for the Premises already?		mm	
(II) H	ave you applied for a water licence and are awaiting response?		TMA	
C. Are y	ou aware of any problems with the water system?		THE T	
(such	ecords available regarding the quality of the water available as geochemistry and bacteriological quality, water treatment lation/maintenance records?	mm		

BUYER'S INITIALS

SELLERS INITIALS

COPYRIGHT SC NEW TYTATE ASSOCIATION

acting Mix Mix 2001

© 2003, Special Columbia Real Spale Association (ISCREA), All rights received. This limit was disveloped by BCREA for the con and reproduction by BC 404/1080<sup>2</sup> and when purious automated as arranging by BCREA. Any other can an exprediction is professed entage with prior written consent of BCREA. This force is not to be altered when priving or ingrediction to professed entage with prior written consent of BCREA. This force is not to be altered when priving or ingrediction to professed entage and professed entage.
BCREA hours in talking for prior use of this force.

DORESS:	317	Brennand St	KASLO		BC	V0G1W0	
2. SERVICES IN	Deuritm		1200	YES	NO	DO NOT	DOES NO
		ble regarding the o	quantity of the water available		8-m		
	the sanita cipal		he Prensitus are connected to Septic	×			
G. Are you	aware of	iny problems with	the sanitary sewer system?		Man.		
H. Are then mainten		ent service contra	cts; (i.e., septic removal or	92/2	7.5.		
		ptic or lagoon and records available?	installed after May 31, 2005,	10000000	Inn.		
3. BUILDING							
A. To the b	est of you	r knowledge, are 1	he exterior walls insulated?	8 mm			
B. To the be	est of you	r knowledge, is the	e ceiling insulated?	gr Smur			
	est of you stos prod		the Premises ever contained			mm	
D. Has a fin		g inspection been	approved or a final occupancy	gran min		CONTRACT.	
approved (I) D by	t: local auti	0.00	wood stove installation been	gus, mm			
F. Are you a rodents o		ny infestation or u	rrepaired damage by insects		MM		
G. Are you a	ware of a	ny structural prob	lems with any of the building	17	MM		
H. Are you a 60 days?	ware of a	ny additions or alt	erations made in the last		mm		
			erations made without a e.g., building, electrical,		mm		
<ul> <li>J. Are you a condition</li> </ul>		The state of the s	the heating and/or central air	20			Bress
K. Are you a basement			r water problems in the walls		min		
L. Are you a	ware of a	ry damage due to	wind, fire or water?	min			

SELLER'S INITIALS

COPHIGHT BE REAL SEVERY ASSOCIATION

© 2015, Briefl Columbia free Dates Association ("BCRA"), All rights received. This form was developed by BCRIA for the use and reproduction by BC MAXTORY and other parties authorized as entiring by BCRIA. Any other loss or reproduction is prohibited enough with prior written consent of BCRIA. This form is not to be observed when privating or reproducing the standard private designs.

#ESSA bears, no failing for prior set of the form.

June 12 2024			PAGE 3 o	# 4 PAGES
DATE OF DISCLOSURE				
ADDRESS: 317 Brennand St KASLO		ac	AORTHO	To a second
3. BUILDING (continued)	YES	NO	DO NOT KNOW	APPLY
M. Are you aware of any roof leakage or unrepaired roof damage?  (Age of roof if known:		2 CM	2	
N. Are you aware of any problems with the electrical or gas system?		1-00		
O. Are you aware of any problems with the plumbing system?		gran		
P. Are you aware of any problems with the swimming pool and/or hot tub?				8-52
Q. Do the Premises contain unauthorized accommodation?		8 m		
R. Are there any equipment leases or service contracts; e.g., security systems, water purification, etc?				gran
<ol> <li>Were these Premises constructed by an "owner builder," as defined in the Homeowner Protection Act, within the last 10 years? (If so, attach required Owner Builder Disclosure Notice.)</li> </ol>				
T. Are these Premises covered by home warranty insurance under the Momeowner Protection Act?		1 335		9-51
U. Is there a current "EnerGuide for Houses" rating number available for these premises?  (i) If yes, what is the rating number?  (ii) When was the energy assessment report prepared?  (IDD:MM/YYY)		grim		
V. To the best of your knowledge, has the premises been tested for radon?  (i) If yes, was the most recent test:			8-25,	
W. Is there a radon mitigation system on the Premises?		9-5		
(i) If yes, are you aware of any problems or deficiencies with the radion mitigation system?		gar		
4.GENERAL				
A. Are you aware if the Premises have been used to grow cannabis (other than as permitted by law) or to manufacture illegal substances?			gen.	
B. Are you aware of any latent defect in respect of the Premises? For the purposes of this question, "latent defect" means a defect that cannot be discerned through a reasonable inspection of the Premises that renders the Premises: (a) dangerous or potentially dangerous to occupants; or (b) unfit for habitation.		gran		
			gran 5	n
BUYER'S INITIALS				INITIALS
KC1982 MEV. NOV 2028			COPYRIGHT BC HIM, B	STATE ASSOCIATION

© 2015. Birtok Columbia Real State Association (YCASAY). All rights reserved. This Sortin was developed by SCRSA for the use and reproduction by SC REALTOSY and other parties, auditorizing a writing by SCRSA. This Sortin is all altered when parties or reproduction by provided except with prior written connect of SCRSA. This Sortin, that is the altered when parties or reproducting the standard pre-set plants.

BCRSA bears to facility for year use of this Sortin.

June 12 2024				PAGE 4 of	4 PAGES
DATE OF DISCLOSURE				_rride + or	4171003
ADDRESS: 317 Brennand St	KASLO		BC	V0G1M0	
4. GENERAL (continued)		YES	NO	DO NOT KNOW	DOES NOT
C. Are you aware of any existing or proposed affecting the Premises (including the Prem as a "heritage site" or as having "heritage v Conservation Act or municipal legislation)?	nises being designated		mm		
D. Are you aware of any existing or proposed affecting the Premises (including the Prem as an archaeological site or as having arch applicable law)?	nises being designated		mn		
The Seller states that the information prov on page 1. Any important changes to this i Buyer prior to closing. The Seller acknowle given to a prospective Buyer.	information made known to	the Sell-	er will be disc	losed by the	Seller to t
The Buyer acknowledges that the Buyer ha Statement from the Seller or the Seller's bro	okerage on thed	ay of		yr.	
The prudent Buyer will use this Property Dis The Buyer is urged to carefully inspect the	e Premises and, if desired,				
nspection service of the Buyer's choice. The Buyer acknowledges that all measur					
BUYER(S) BU	YER(S)		BUYERS		
The Seller and the Buyer understand that ne Brokers or Representatives warrant or guara 1982; represent from that their Corporation technicals are seried or controlled by the Corpolan Auditorial April review 84.37.	intee the information provid	led abou	t the Premises	70P) and or the so	ality of latinophy po
KCHILL REV. NOV 2023			co	PRINCIPLE BC REAL E	CHINE ACCOUNTS

writing by BCHLA. Buy after use or reproduction is provided everywhich prior writing company of BCHLA. This beam is not to be altered when privileg or reproducing the comband pre-set proving.

BCMEA bears no fallidly for your use of this form.

## **EXPENSES**

## **Property Taxes:**

2024 \$3888.69



## **Municipal Water:**

2023 \$307 approx. / year



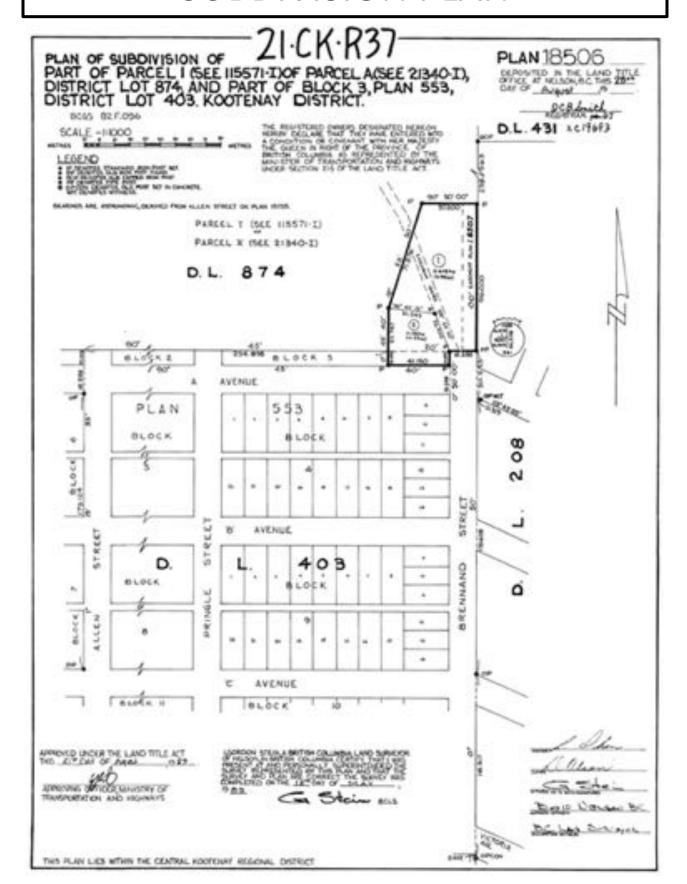
## **Hydro (FortisBC):**

2023 \$590 approx. / month



<sup>\*</sup>Buyers must do their own due diligence of services/utilities availability and the connection/installation costs involved.

## SUBDIVISION PLAN



# LTSA MAP



Interest Building Strata Return To Crown

Parcels By Class Bare Land Strata Crown Subdivision

Air Space Common Ownership Part of Primary

Subdivision Park Primary

Absolute Fee Book Road

# **RDCK MAP**



## Area of Interest (AOI) Information

Area: 0.91 acres

Jun 12 2024 16:37:07 Eastern Daylight Time



# **RDCK REPORT**

### Cadastre - Property Lines

	Felie	PID	Site Address	Site Address Actual Use	
1	786.03369.500	014-641-887	317 BRENNAND ST, RURAL KASLO	Residential Dwelling with Suite	NEP18506

	LTO Number	Let	Block	District Lot	Land District
1	CA9087677	1		874	KOOTENAY

	Legal Long	Lot Size	Lot Description	Area(acres)
1	LOT 1, PLAN NEP18506, DISTRICT LOT 874, KOOTENAY LAND DISTRICT, EXCEPT PLAN NEP83161	.913	ACRES	0.91

### Addressing

	Full Address	Unit	Number	Street Name	Street Type	Community	Count
1	317 BRENNAND ST		317	BRENNAND	ST	Kaslo	1

#### Electoral Areas

•	Area Name	Director	Area(acres)	
1	Electoral Area D	Aimee Watson	0.91	
2	Kaslo	Suzan Hewat	< 0.01	

#### Fire Service Areas

•	Bylaw	Department	Area(acres)
1	2003	KASLO	0.88
2	2300	KASLO	0.03

### Water Systems

	District	Bylaw	Service Type	Area(acres)
1	MCDONALD CREEK	2799	RDCK OWNED	0.91
2	KASLO		MUNICIPAL.	< 0.01

### Zoning

ı	•	Zoning Class	Class Description	Area Name	Bylaw Number	Area(acres)
	1	R1	Single and Two Family Residential	Village of Kaslo	1130	< 0.01

### Official Community Plan

•	Bylaw	Class	Class Description	Legend	Area(acres)
1	2435	RS	Suburban Residential	Suburban Residential	0.91

## Non Standard Flooding Erosion Area

•	Fan Name	Watercourse Name	Fan Type	Rating	Area(acres)
1	McDonald Creek	McDonald Creek	D	E	0.91

# **SUMMARY**

### 317 BRENNAND ST Rural BC

PIO	014-641-887
Registered Owner	MA*, J*
Legal Description	LOT 1 DISTRICT LOT 874 KOOTENAY DISTRICT PLAN 18506 EXCEPT PLAN NEP83161
Plan	NEP18506
Zoning	
Community Plan(s)	OCP: RS - Suburban Residential, not in ALR



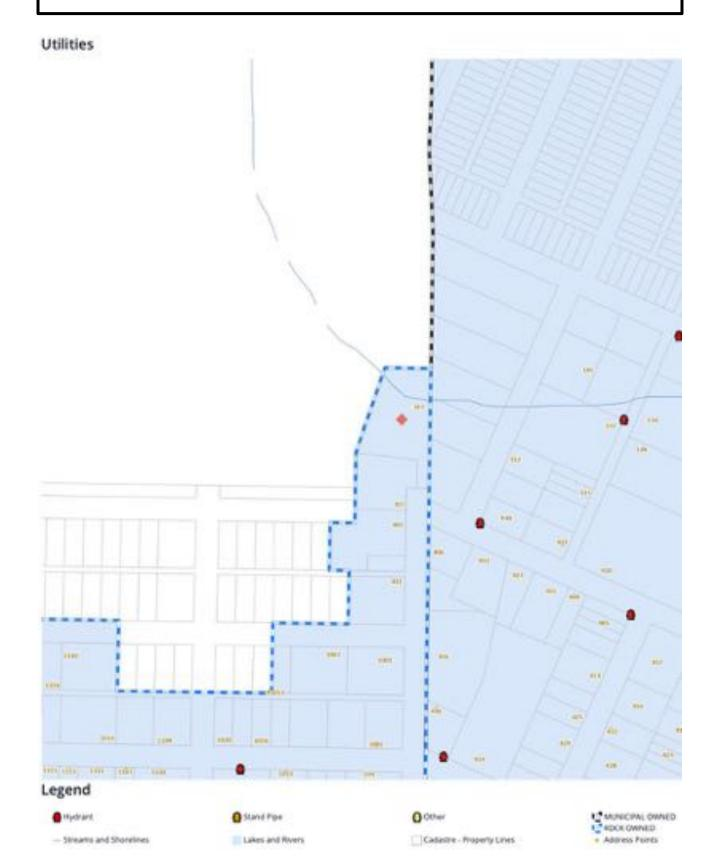
Year Built	1965	Structure	RESIDENTIAL DWELLING WITH SUITE
Lot Size	39572.38 ft <sup>±</sup>	Bedrooms	4
Bathrooms	3	Dimensions	
Max Elev.	675.17 m	Min Elev.	649.25 m
Floor Area	2480 Pt <sup>2</sup>	Walk Score	23 / Car-Dependent
Transit Score	-	Annual Taxes	\$3,846.97

ASSESSMENT			APPRECIATION				
	2023	*	2024		Date	(5)	% Growth
Building	\$552,000	◆ 16.67	\$644,000	Assessment	2024	\$783,000	♠ 77.95
Land	\$114,000	♣ 21.93	\$139,000	Sales History	10/06/2021	\$440,000	◆ 13:38
Total	\$666,000	<b>◆</b> 17.57	\$783,000		07/07/2015	\$388,067	<b>◆</b> 80.5
					31/08/2007	\$215,000	

ELOPMENT APPLICATIONS SCHOOL CATCHMEN		HMENT		
		Elementary	Nearest Middle	Secondary
	Catchment	JV Humphries	Trafalgar Middle School	[V Humphries
	School District	50 8	50.8	508
	Grades	K-12	6-8	K-12

The enclosed information, while deemed to be correct, is not guaranteed.

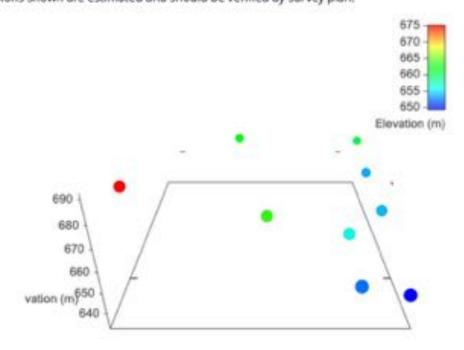
# **UTILITIES MAP**



# **ELEVATION**



The lot dimensions shown are estimated and should be verified by survey plan.



Max Elevation: 675.17 m | Min Elevation: 649.25 m | Difference: 25.91 m

# FLOOD MAP



# **ZONING**

## **Subject Property Designation Summary**

Datasource	Subject Property Designation
Zoning	Not Applicable
Official Community Plan	RS - Suburban Residential
Neighbourhood Community Plan	Not Applicable

## Zoning



## **Subject Property Designations:**

Not Applicable

## Layer Legend:

Code	Description
RI	Single Family and Two Family Residential Zone
P1	Park and Open Space Zone

# COMMUNITY INFORMATION

Туре	Centre	Distance (km)	<b>Driving Time</b>
School	J.V. Humphries, Kaslo	230m	1 min
Shopping	Front Street, Kaslo	1	4 min
A i un a ut	West Kootenay Regional Airport, Castlegar	110	1 hr 34 min
Airport	Trail Regional Airport	147	1 hr 59 min
	Kelowna, BC	335	4 hr 37 min
	Nelson, BC	69.5	1 hr 4 min
Major Citios	Spokane, WA	307	4 hr 2 min
Major Cities	Cranbrook, BC	227	3 hr 30 min
	Calgary, AB	604	7 hr 12 min
	Vancouver, BC	727	8 hr 26 min
	Victorian Community Health Centre, Kaslo	600m	4 min
Hospital/	North Kootenay Lake Community Services	1	3 min
Medical Centre	Kootenay Boundary Regional Hospital, Trail	140	1 hr 58 min
	Kootenay Lake Hospital, Nelson	69.1	1 hr 3min
	Kootenay Lake Dental Clinic, Nelson	68.8	1 hr 2 min
Dentist	Nelson Ave Dental Clinic, Nelson	67.4	59 min
	Silverton Dental Clinic, Silverton	51.4	48 min
<b>Postal Services</b>	Canada Post, Kaslo	650m	2 min
Library	Kaslo Library	950m	3 min

#### Kaslo

Kaslo, with a population of just 1,000 is actually the largest community on the main body of Kootenay Lake. Kaslo is nestled in a valley, surrounded by a lush forest and Kootenay Lake. Downtown is thriving with artisans and artists, and a beautiful park with pristine beaches lines the village. Heritage buildings have been lovingly restored, along with the S.S. Moyie, the world's oldest intact sternwheeler.

The area's waterways and surrounding mountains provide plenty of opportunity for outdoor adventure.

#### **Outdoor Recreation**

Explore Kootenay Lake in a powerboat, sailboat, kayak, or canoe. Renting a houseboat from Kaslo's Shipyard's fleet is another option. Go hiking on groomed trails or wilderness terrain in provincial parks. There are no less than five of these (and one rugged conservancy) nearby, including the stunning Kokanee Glacier Provincial Park. Boating, sport fishing, swimming, waterskiing, kayaking, canoeing, scuba diving, hiking, mountain & tour biking, ATV touring, golfing, horseback riding, cross-country skiing, snowmobiling, cat-skiing, heli-skiing, paragliding.

Weather		
Average Yearly Rainfall (mm): 698	Average Yearly Snowfall (cm): 188	
Average Highest Temperature (c): 25	Average Lowest Temperature (c): -5	

## **COMMUNITY INFORMATION**

#### **Recreational Facilities**

Facilities in and around Kaslo include a 9-hole golf course, Ice Arena for public skating, hockey and curling, a number of Provincial Parks and campgrounds, a skateboard park, public beaches, tennis courts and riding arena.

### **Historic and Heritage Sites**

Kaslo village itself is home to several important historic and heritage sites including the SS Moyie, the world's oldest intact passenger sternwheeler. Its restoration has been passionately pursued by spirited volunteers for more than half a century. Abroad the SS Moyie enter a world of classic Victorian design and engineering and learn a whole lot about Kootenay Lake history.

#### **Festivals and Events**

Give a big round of applause to this tiny community for hosting an exceptionally charming jazz event.

<u>The Kaslo Jazz Festival</u> draws music-lovers from far and wide in August, as people come to see live music from international swing, blues and jazz musicians. The music festival has been staged every August since 1991. Audiences line the beach to enjoy incredible jazz music performed from a floating stage.

<u>The IDidaRide and Run</u> is another popular event for keen runners and mountain bikers, held in August. The event offers five events-three rides and two runs. The 41km is a ride only, while the 20km and 8.5km are ride or run events.

<u>May Days</u> is a century old Kaslo tradition, featuring maypole dancing, loggers' sports, and a parade that offers double the fun by circling the village centre twice.

### Geography

The village of Kaslo is the largest community located on the main body of Kootenay Lake. Most of the village of Kaslo sits on the floodplain formed by the outflow of the Kaslo River. The remainder of the village is located on bench land above the downtown core. The village is framed by the Purcell Mountain Range to the east and the Selkirk Mountain Range to the west. Mount Loki (2,779m/9,117ft) rises dramatically across Kootenay Lake and is a popular hike for locals. The Selkirks are home to the Goat Range and Kokanee Glacier Provincial Parks. Both parks offer a full range of four season recreational opportunities.

### **Economy**

Overall, the average employment rate of Kaslo, BC is growing at an average of 0.14% per year over the past 15 years. In the last two census, its employment rate grew by 9 per cent, an average growth rate of 4.57% from 2011 to 2016. A growing employment rate signals that competition between job applicants are intensifying and that finding a job is becoming harder. It can also mean lower tax revenues for governments in the next few years, as people will have lower incomes to be taxed.

#### Government

The Village of Kaslo is governed by a Mayor and four councillors and is administered by three professional staff.

# **PICTURES**













# RESOURCES

Kul Nijjar, Your Kootenay Property Matchmaker: <a href="http://kootenaybc.com">http://kootenaybc.com</a>

Village of Kaslo: <a href="http://www.kaslo.ca/">http://www.kaslo.ca/</a>

For land use and planning, business licensing, taxes, permits inside of the Village of Kaslo limits.

Regional District of Central Kootenay: http://www.rdck.ca/

For building permits, land use and planning, fire services, parks and recreation etc. inside Areas A-K.

Chamber of Commerce: <a href="http://www.kaslochamber.com/">http://www.kaslochamber.com/</a>

Kaslo and Area Guide: http://visitkaslo.com/

Municipal Garbage Collection: <a href="http://www.kaslo.ca/content/municipal-waste-collection">http://www.kaslo.ca/content/municipal-waste-collection</a>

Municipal garbage collection is in on Tuesdays. Your garbage must be out by 8:00am to guarantee collection.

Bags must have an orange tag sold by either the Village Office or Kaslo Husky (Mohawk). The cost of a tag is the same as the tipping fee for a bag of residential garbage at the RDCK\* transfer station. \*There is no minimum number of bags covered by taxes or annual user fees. You must buy tags for all garbage that you put out.

Recycle BC blue container curbside collection is at no additional fee and is not funded through user fees or property taxation.

Waste Disposal: http://www.rdck.ca/EN/main/services/waste-recycling

Water Analysis: <a href="https://kaslo.civicweb.net/filepro/documents/7399">https://kaslo.civicweb.net/filepro/documents/7399</a>
\*Open latest Circulation Package for up-to-date water analysis reports

#### **Health Care:**

Victorian Community Health Centre: 250-353-2291 ext.5

#### Satellite TV Providers:

Shaw: https://www.shaw.ca/tv/satellite-tv

#### Internet

Kaslo infoNet Society: <a href="https://kin.bc.ca/">https://kin.bc.ca/</a>

East Shore Internet Society: <a href="http://www.eastshoreinternet.ca/">http://www.eastshoreinternet.ca/</a>

Columbia Wireless: http://columbiawireless.ca/

Telus: https://www.telus.com

#### Hospital

Victorian Community Health Centre: https://www.interiorhealth.ca

### **Post Office**

Canada Post: https://www.canadapost.ca